Case 1:00-cv-00183-TFH Document 124 Filed 01/15/16 Page 1 of 58

Consolidated Civil Action No. 1:00CV00183TFH

UNITED STATES DISTRICT COURT FOR THE DISTRICT OF COLUMBIA

ANACOSTIA WATERSHED SOCIETY, et al., Plaintiffs,))
V.	ý)
DISTRICT OF COLUMBIA WATER AND) Consolidated
SEWER AUTHORITY, and THE DISTRICT) Civil Action No. 1:00CV00183TFH
OF COLUMBIA,)
Defendants,)
)
and)
)
THE UNITED STATES OF AMERICA,)
Plaintiff,)
)
V.)
	ý)
DISTRICT OF COLUMBIA WATER AND	ý
SEWER AUTHORITY, et al., and THE	ý
DISTRICT OF COLUMBIA,	ý
Defendants.	ý)
	,)

FIRST AMENDMENT TO CONSENT DECREE

TABLE OF CONTENTS

I.	JURISDICTION AND VENUE
II.	APPLICATION AND SCOPE
III.	OBJECTIVES
IV.	DEFINITIONS
V.	OVERVIEW
VI.	SELECTED CSO CONTROLS AND SCHEDULES
VII.	MODIFICATIONS TO SELECTED CSO CONTROLS AND SCHEDULES
VIII.	CONTROL SYSTEM COMPLIANCE AND POST-CONSTRUCTION MONITORING
IX.	LOW IMPACT DEVELOPMENT RETROFIT
X.	EPA APPROVAL OF PLANS AND SUBMISSIONS
XI.	REPORTING
XII.	STIPULATED PENALTIES
XIII.	FORCE MAJEURE
XIV.	DISPUTE RESOLUTION
XV.	RIGHT OF ENTRY
XVI.	NOT A PERMIT/COMPLIANCE WITH OTHER STATUTES/REGULATIONS 40
XVII.	FAILURE OF COMPLIANCE
XVIII.	EFFECT OF DECREE AND NON-WAIVER PROVISIONS
XIX.	COSTS OF SUIT
XX.	CERTIFICATION OF SUBMISSIONS
XXI.	FORM OF NOTICE
XXII.	MODIFICATION
XXIII.	PUBLIC COMMENT

XXIV. CONTINUING JURISDICTION OF THE COURT	47
XXV. APPENDICES	. 48
XXVI. TERMINATION	. 48
XXVII. SIGNATORIES	. 49

WHEREAS, on February 2, 2000, the Plaintiffs, Anacostia Watershed Society, Kingman Park Civic Association, American Canoe Association, Friends of the Earth, Sierra Club, and Mary Stuart Bick Ferguson ("Citizen Plaintiffs") filed an action, Civil Action No. 1:00CV00183TFH, against the District of Columbia Water and Sewer Authority (hereinafter "DC Water") and its then General Manager, Jerry Johnson, pursuant to Sections 309(b) and (d) and 505 of the Federal Water Pollution Control Act, as amended by the Clean Water Act of 1977 and the Water Quality Act of 1987 ("Clean Water Act" or "the Act"), 33 U.S.C. §§1319(b) and (d), and 1365;

WHEREAS, on December 20, 2002, Plaintiff, the United States of America, on behalf of the United States Environmental Protection Agency ("EPA"), filed a Complaint against DC Water and the District of Columbia ("District"), which case was consolidated with the pending matter against DC Water for the alleged violations of the Clean Water Act;

WHEREAS, the Complaints alleged that DC Water violated the Clean Water Act, 33 U.S.C. §§1251 <u>et seq.</u>, by failing to comply with the District of Columbia Water Quality Standards, effluent limitations and other conditions established in the National Pollutant Discharge Elimination System ("NPDES") Permit No. DC0021199 issued to DC Water by EPA under Section 402 of the Act, 33 U.S.C. §1342, and by failing to properly manage, operate and maintain all collection, pumping facilities, treatment and/or combined sewer overflow ("CSO") control facilities or combined sewer systems ("CSS") owned and/or operated by DC Water;

WHEREAS, the United States further asserted, <u>inter alia</u>, a claim against the District of Columbia pursuant to Section 309(e) of the Act, 33 U.S.C. §1319(e), and Fed. R. Civ. P. 19(a);

WHEREAS, the United States, the Citizen Plaintiffs, and DC Water have resolved the claims for alleged violations of the Nine Minimum Controls and for the performance of certain

projects in a partial consent decree, entered by the Court on October 10, 2003 ("Partial Consent Decree");

WHEREAS, in that Partial Consent Decree, DC Water agreed to pay a civil penalty and to perform Supplemental Environmental Projects and a Citizen Community Project;

WHEREAS, on April 26, 2004, Plaintiffs and Defendants entered into a stipulation which provided in essence that Defendants would not contest their liability for certain claims; that Plaintiff United States waived its claims for any additional civil penalties and dismissed with prejudice its claims under Count Three of its Complaint; and that Citizen Plaintiffs also waived their claims for civil penalties;

WHEREAS, DC Water submitted a draft Long Term Control Plan to EPA in June, 2001. Thereafter, DC Water finalized the Long Term Control Plan in July 2002 ("LTCP") and submitted it to EPA in August, 2002;

WHEREAS, DC Water provided for public participation in development of the Long Term Control Plan through public hearings at various locations throughout the District of Columbia, stakeholder meetings, and other means;

WHEREAS, the recommended control plan in Section 13 of the LTCP provides for, <u>inter</u> <u>alia</u>, three or more underground storage tunnels to hold up to 193 million gallons of the combined wastewater and stormwater during wet weather and to thereby reduce CSOs significantly;

WHEREAS, the Parties and the Citizen Plaintiffs stipulated and agreed and on September 22, 2004, the Court ordered, that issues pertaining to the scope of Section 402(q) of the Clean Water Act, 33 U.S.C. § 1342(q), including whether the measures proposed in DC Water's August, 2002 LTCP conform to the water quality standards of the District of Columbia, would

not be addressed in this consolidated action, but rather EPA agreed to address such issues outside the context of this lawsuit in, <u>inter alia</u>, the modification of DC Water's NPDES permit that was pending at that time;

WHEREAS, EPA is the permitting agency and noticed an NPDES Permit containing Phase II conditions for public comment on March 18, 2004. EPA issued the final version of the Permit on December 14, 2004. The Fact Sheet to the final permit states that EPA has determined that, "based upon current information, including but not limited to documentation in the LTCP and the District of Columbia Department of Health's analysis and interpretation of its water quality standards, DC Water has demonstrated, pursuant to Section II.C.4.b of the 1994 CSO Policy, that the CSO control program will not preclude the attainment of water quality standards or the receiving waters' designated uses or contribute to their impairment." The Fact Sheet further provides that this determination is subject to post-construction monitoring adequate to verify compliance with water quality standards, in accordance with Section II.C.4.b and II.C.9 of the 1994 CSO Policy;

WHEREAS, because DC Water is unable to comply with the water quality based CSO effluent limits in the Phase II conditions of its NPDES Permit until such time as it has completed implementation of the CSO controls in its LTCP, the Parties entered into a consent decree, entered by the Court on March 23, 2005 ("2005 Consent Decree"), to establish a judicially enforceable schedule for implementation of the CSO controls in the LTCP;

WHEREAS, in a March 19, 2008 ruling on a permit appeal, the EPA Environmental Appeals Board ruled that District of Columbia water quality standards required that any compliance schedules for attainment of effluent limits for total nitrogen ("Total Nitrogen Limit") and phosphorus must be included in DC Water's NPDES Permit;

Case 1:00-cv-00183-TFH Document 124 Filed 01/15/16 Page 7 of 58

Consolidated Civil Action No. 1:00CV00183TFH

WHEREAS, on August 31, 2010, EPA re-issued DC Water's NPDES permit. The reissued permit requires DC Water to design, construct and Place in Operation (as defined below) the facilities needed for DC Water to attain the Total Nitrogen Limit in the re-issued NPDES permit, and sets forth a schedule for DC Water to place such facilities into operation and to attain compliance with the Total Nitrogen Limit;

WHEREAS, in 2008, DC Water prepared a first revision to its LTCP which is called "DC Water's Total Nitrogen Removal/Wet Weather Plan" ("TN/Wet Weather Plan"). The TN/Wet Weather Plan sets forth DC Water's proposal and schedule to attain the Nitrogen Limit and related limits for phosphorus in its NPDES Permit, to satisfy its wet weather treatment obligations, and to optimize operations at Blue Plains (as defined below). On September 23, 2008, DC Water submitted to EPA the Anacostia River Facility Plan summary report and detailed implementation schedule ("Summary Report"). The Summary Report, which was approved by EPA on July 27, 2010, provides plans for implementing the wet weather aspects of the TN/Wet Weather Plan. The Summary Report is attached as **Appendix D** to this First Amendment to Consent Decree ("Consent Decree");

WHEREAS, the plans for reconfiguring and enlarging the Anacostia River tunnels and related facilities have been expanded upon by DC Water in accordance with the Summary Report, and these facilities are now under design and construction;

WHEREAS, DC Water has also completed a number of additional CSO control projects since the Partial Consent Decree was entered, including, but not limited to, projects to separate combined sewers in the Anacostia and the Rock Creek sewersheds, rehabilitate the Main & O, East Side, and Poplar Point Pumping Stations, improve regulators, eliminate outfalls, and install Green Infrastructure at multiple sites throughout the District;

Case 1:00-cv-00183-TFH Document 124 Filed 01/15/16 Page 8 of 58

Consolidated Civil Action No. 1:00CV00183TFH

WHEREAS, the 2005 Consent Decree calls for DC Water to control CSOs in the Potomac River and Rock Creek sewersheds by implementing Gray CSO Controls, including storage tunnels in each sewershed with combined storage capacities of 67.5 million gallons in the aggregate, rehabilitation of the existing Potomac Pumping Station, constructing a new Potomac Tunnel dewatering pumping station, and CSO outfall diversion, consolidation, and separation;

WHEREAS, in 2013, DC Water prepared and submitted to EPA a second revision to its LTCP which proposed substituting Green/Gray CSO Controls in the Potomac sewershed and Green CSO Controls in the Rock Creek sewershed for the corresponding Gray CSO Controls proposed in the LTCP. The new controls proposed in the second revision to the LTCP are summarized and depicted in **Appendix E** to this Consent Decree. The analyses submitted by DC Water in support of the second revision to the LTCP demonstrated that these Green/Gray CSO Controls and Green CSO Controls are projected to provide a degree of control equivalent to the Gray Controls in the LTCP. Following EPA's response to the second revision to the LTCP, DC Water filed a request to modify the affected CSO controls and deadlines pursuant to Section VII of the 2005 Consent Decree (Modifications to Selected CSO Controls and Schedules).

WHEREAS, as required by Section XXII of the 2005 Consent Decree (Modification), DC Water conducted a public participation process prior to submitting its modification request. The public participation process also included the proposed amendments to incorporate the reconfigured and enlarged Anacostia tunnels and related facilities according to the Summary Report and the more efficient designs for the Anacostia River Selected CSO Controls;

WHEREAS, the Parties have agreed to enter into this Consent Decree to reflect the above-described changes to the Selected CSO Controls and Schedules;

WHEREAS, DC Water contends that, pursuant to Section 202 of its enabling legislation,

Case 1:00-cv-00183-TFH Document 124 Filed 01/15/16 Page 9 of 58

Consolidated Civil Action No. 1:00CV00183TFH

which provides, with certain exceptions not applicable here, that DC Water is subject to all laws applicable to offices, agencies, departments, and instrumentalities of the District government, DC Water is subject to the requirements of the Anti-Deficiency Act, 31 U.S.C. §§1341 <u>et seq.</u>, to the same extent as other agencies of the District of Columbia;

WHEREAS, the Parties agree, without adjudication of facts or law, that settlement of this matter in accordance with the terms of this Consent Decree is in the public interest, and have agreed to entry of this Consent Decree without trial of any issues, and the Parties hereby stipulate that, in order to resolve the claims for alleged violations of water quality standards stated in the Complaint of the United States, and to provide for compliance with the water quality-based effluent CSO limits in DC Water's modified NPDES permit, this Consent Decree should be entered;

WHEREAS, the Court, upon consideration of the judicial record before it and review of this Consent Decree, also finds that settlement of this matter and entry of this Consent Decree is fair and in the public interest and will address the underlying causes of the violations. The Court also finds that it should exercise continuing jurisdiction over this matter to resolve disputes and, should the need arise, to modify the obligations in this Consent Decree;

AND WHEREAS, settlement and entry of this Consent Decree does not constitute an admission of liability by DC Water or the District of Columbia;

NOW THEREFORE, before taking any testimony, and without any adjudication of any fact or law, it is hereby ORDERED, ADJUDGED, and DECREED as follows:

I. JURISDICTION AND VENUE

This Court has jurisdiction over the subject matter of this action, and over the
 Parties hereto, pursuant to Sections 309 and 505 of the Clean Water Act, 33 U.S.C. §§ 1319,
 1365, and 28 U.S.C. §§ 1331, 1345, 1355, and 1367. Venue is proper in the District of Columbia

pursuant to Section 309 of the Clean Water Act, 33 U.S.C. § 1319, and 28 U.S.C. §§ 1391 and 1395(a).

II. APPLICATION AND SCOPE

2. The provisions of this Consent Decree shall apply to and be binding upon the Parties to this action, and their agents, employees, successors and assigns, as well as to all persons acting under the direction and/or control of DC Water, including but not limited to third party firms, corporations, consultants, and contractors.

3. DC Water shall provide a copy of this Consent Decree to any consultant and contractor selected or retained to perform any activity required by this Consent Decree upon selecting or retaining such consultant or contractor.

4. No later than thirty (30) days prior to transfer of any ownership interest, operation, management, or other control of the CSS (as defined below), DC Water shall give written notice and provide a copy of this Consent Decree to any such transferee or successor in interest. DC Water shall require, as a condition of any such sale or transfer, that the purchaser or transferee agree in writing to be bound by this Consent Decree and submit to the jurisdiction of this Court for its enforcement. DC Water shall also notify, in writing, EPA Region III, the United States Attorney for the District of Columbia, and the United States Department of Justice, in accordance with Section XXI (Form of Notice), of any such planned transfer at least thirty (30) days prior to the transfer.

III. <u>OBJECTIVES</u>

5. It is the express purpose of the Parties in entering this Consent Decree to further the objectives of the Act, as enunciated at Section 101 of the Act, 33 U.S.C. § 1251. All plans, reports, construction, and other obligations in this Consent Decree or resulting from the activities required by this Consent Decree shall have the objective of achieving full compliance with the

Clean Water Act, all applicable Federal and local regulations, and the terms and conditions of DC Water's NPDES Permit, and to meet the objectives of the 1994 CSO Policy (as defined below).

IV. **DEFINITIONS**

6. Unless otherwise defined herein, the terms used in this Consent Decree shall have the meaning given to those terms in the Clean Water Act, 33 U.S.C. §§ 1251 <u>et seq.</u>, the regulations promulgated thereunder, and EPA's 1994 CSO Policy.

7. The following terms used in this Consent Decree shall be defined as follows:

"Blue Plains" means the District of Columbia advanced wastewater treatment plant at Blue Plains.

"Collection System" means both the separate sanitary sewer and combined sewer systems within the District of Columbia.

"Combined Sewer Collection System" or "CSS" means the pipelines, pumping stations, treatment facilities and appurtenances in the District of Columbia which are designed to convey wastewaters and stormwater through a single pipe system to combined sewer overflow outfalls and/or treatment works. It includes the CSS and CSO facilities described in the NMC Report (as defined below), as well as any future additions or modifications required by this Consent Decree and the Partial Consent Decree.

"Combined Sewer Overflow" or "CSO" means a discharge from the CSS at a CSO outfall designated in the Permit.

"2005 Consent Decree" means the consent decree entered by the Court in this action on March 23, 2005.

"Consent Decree" or "Decree" means this First Amendment to Consent Decree, which amends and supersedes the 2005 Consent Decree.

"Consolidation" or "Outfall Consolidation" means elimination of a permitted CSO outfall by routing the discharge so that it is joined with one or more other permitted CSO outfall(s), or by connecting it with a storage/conveyance tunnel. Consolidation of outfalls does not reduce the volume of the overflow but does allow its location to be changed.

"Contract Award" or "Award Contract" means the date on which a contract is signed by both DC Water and the other party to the contract.

"Construction" means the act of building a facility.

"1994 CSO Policy" means EPA's April 19, 1994 CSO Control Policy, published at 59 Fed. Reg. 18,688, and incorporated into the Clean Water Act pursuant to the Wet Weather Water Quality Act, Section 402(q) of the Clean Water Act, 33 U.S.C. § 1342(q).

"DC Water" means the District of Columbia Water and Sewer Authority and any successors thereto.

"Detailed Design" means the final stage of preparing contract documents to be used to receive bids for construction of a facility.

"District" means the Government of the District of Columbia.

"Effective Date of the First Amendment to the Consent Decree" means the date on which this First Amendment to Consent Decree is approved and entered by the Court.

"Enhanced Clarification Facility" or "ECF" means those facilities at Blue Plains which are to replace the excess flow treatment facilities at Blue Plains. The ECF includes a combination of process units located on the end of the Blue Plains Tunnel ("BPT"), designed to empty the BPT and distribute flow from the BPT. Flows treated in and distributed from the ECF will be discharged as a CSO Bypass from Outfall 001 and/or Outfall 002 as provided in the NPDES Permit. Disinfection by chlorination will be followed by de-chlorination.

"Facility Plan" or "Facility Planning" means preparing an engineering study to develop additional definition of the Selected CSO Controls as may be necessary for preliminary design. Examples of Facility Planning activities include, but are not limited to, planning level geotechnical investigations, developing proposed alignments for the tunnels, identifying land acquisition and required approvals, establishing bases for design, establishing system hydraulics, siting shafts, regulators and pumping stations, and other elements needed to define the function and interaction of the Selected CSO Controls in the LTCP.

"Final Nitrogen Limit" means a limit on the discharge of total nitrogen from Blue Plains as specified in the NPDES Permit.

"Gray CSO Controls" means structural facilities, including but not limited to combined sewer separation, pumping stations, pipelines and conveyance and treatment facilities to control CSO discharges.

"Green CSO Controls" means the use of Green Infrastructure to control CSO discharges.

"Green/Gray CSO Controls" means the use of combinations of Green Infrastructure and Gray CSO Controls.

"Green Infrastructure" or "GI" means both LID and LIDR.

"Long Term Control Plan" or "LTCP" means the plan for controlling CSOs from DC Water's CSS that was prepared by DC Water pursuant to the 1994 CSO Policy and submitted to EPA as a final report in August, 2002, and all supplements thereto.

"Low Impact Development" or "LID" means design and techniques that store, infiltrate, evaporate and detain runoff, including, but not limited to, practices that mimic predevelopment site hydrology as identified in the District's stormwater management regulations and guidebook and in "Greening CSO Plans: Planning and Modeling Green Infrastructure for Combined Sewer

Overflow (CSO) Control", U.S. Environmental Protection Agency, March 2014, Publication # 832-R-14-001.

"Low Impact Development Retrofit" or "LIDR" means the modification of an existing site to accomplish LID goals. In this Decree, LIDR refers to both LID and LIDR.

"MGD" means million gallons per day.

"NMC Report" means the report entitled District of Columbia Water and Sewer Authority, EPMC III-Sewer System, "Combined Sewer System Nine Minimum Controls Summary Report", Draft, July 1999 (Engineering Program Management Consultant III, Greeley and Hansen, Program Manager).

"NPDES Permit" means National Pollutant Discharge Elimination System ("NPDES") permit number DC0021199 issued to DC Water pursuant to Section 402 of the Clean Water Act, 33 U.S.C. § 1342, and any future, extended, modified or reissued permit.

"Partial Consent Decree" means the Consent Decree in this consolidated action entered by this Court on October 10, 2003, resolving, <u>inter alia</u>, Plaintiffs' claim for failure to implement Nine Minimum Controls.

"Parties" means the United States of America, DC Water and the District of Columbia.

"Person" means an individual, corporation, partnership, association, State, municipality, commission, or political subdivision of a State, or any interstate body.

"Place in Operation" means to achieve steady state operation and to operate consistently in such a way as to accomplish the intended function, even though all construction close-out activities (such as completion of a punchlist and resolution of contract disputes or close-outs) may not yet be completed.

"Required Approvals" means approvals and/or permits required from agencies of the

District of Columbia government (other than DC Water itself), the federal government or any other governmental or private entity or person.

"Selected CSO Controls" or "Selected Controls" means the controls and projects that are comprised by the recommended control plan in Section 13 of the LTCP as subsequently modified and enumerated in Section VI (Selected CSO Controls and Schedules).

"Separation" or "Sewer Separation" means separation of sewers carrying stormwater and sanitary wastes, so that stormwater and sanitary wastewater each are conveyed through a separate system of pipes. For those portions of the CSS that are separated pursuant to this Decree or that were separated pursuant to the 2005 Consent Decree, the permitted CSO outfall may remain as a discharge point but shall discharge only stormwater after its separation. For Sewer Separation, in areas targeted for Green Infrastructure, the area managed by sewer separation may be accounted for as achieving the 1.2" retention standard for that area.

"Settling Defendants" means DC Water and the District of Columbia.

"Summary Report" means the Anacostia River Facility Plan summary report and detailed implementation schedule submitted by DC Water to EPA on September 23, 2008, and approved by EPA on July 27, 2010.

"The 1.2" Retention Standard" means the volume of water runoff produced by 1.2 inches of rain falling on an impervious surface.

V. <u>OVERVIEW</u>

A. Selected CSO Controls from the LTCP

8. The LTCP provides for control of CSO discharges to the Anacostia River, the Potomac River, and to Rock Creek and its Piney Branch tributary ("receiving waters"). The Selected CSO Controls comprise a system of underground storage tunnels and pumping stations designed to reduce CSO discharges to the receiving waters and to convey stored combined flow

to Blue Plains for treatment. Other elements of the LTCP include LIDR, Sewer Separation, Outfall Consolidation, CSO monitoring, public notification, intercepting sewers, regulator improvements and improvements to excess flow treatment facilities at Blue Plains.

B. Total Nitrogen/Wet Weather Plan-Related Changes to the Selected CSO Controls for the Anacostia Sewershed

9. The Summary Report (Appendix D) embodies certain changes to the Selected CSO Controls that implement the wet weather aspects of DC Water's TN/ Wet Weather Plan. Those changes, which are herein memorialized, include the use of enhanced clarification for treatment of certain wet weather flows consistent with the terms and conditions of DC Water's NPDES Permit, design and construction of a tunnel from the Main and O Street Pumping Station site to Blue Plains (the "Blue Plains Tunnel"), a 225 mgd Blue Plains Tunnel Dewatering Pumping Station, a 225 mgd Enhanced Clarification Facility ("ECF") to provide high-rate treatment of certain wet weather flows at Blue Plains, and other modifications to the Selected CSO Controls derived from the facility planning work summarized in the Summary Report.

C. Green/Gray CSO Control-Related Changes to the Selected CSO Controls and Schedules for the Potomac and Rock Creek Sewershed.

10. This Consent Decree also incorporates changes to the Selected CSO Controls and related schedules to incorporate substitution of Green/Gray CSO Controls in the Potomac sewershed and Green CSO Controls in the Rock Creek sewersheds as set forth in the second revision to the LTCP and summarized at Appendix E.

11. **Green/Gray CSO Controls for the Potomac Sewershed.** The Green/Gray CSO Controls in the Potomac sewershed are designed to take advantage of and build upon the additional conveyance and treatment capacity provided by the Blue Plains Tunnel, the Blue Plains Tunnel Dewatering Pumping Station, and the ECF. For Outfalls 025, 026, 027, 028 and 029, DC Water will implement a combination of targeted Sewer Separation and Green

Infrastructure for these outfalls. For Outfalls 020, 021, 022 and 024, DC Water will reduce the capacity of the Potomac Tunnel from 58 million gallons to 30 million gallons. Accordingly, the Green/Gray CSO Controls for the Potomac sewershed incorporated in this Consent Decree include substituting a smaller Potomac tunnel for the larger tunnel in the Selected CSO Controls from the LTCP, connecting the Potomac Tunnel to the Blue Plains Tunnel, the Green Infrastructure Program in **Appendix F** to this Decree, and targeted Sewer Separation. Because the Potomac and Anacostia Tunnel Systems will be interconnected, the total system storage available will not be less than 187 million gallons. The analyses submitted by DC Water in support of the second revision to the LTCP demonstrate that these Green/Gray CSO Controls and Green CSO Controls are projected to provide a degree of control equivalent to the Gray Controls in the LTCP.

12. Green/Gray CSO Controls for the Rock Creek Sewershed. DC Water will substitute Green Infrastructure for the Piney Branch Storage Tunnel. Accordingly, the Green CSO Controls for the Rock Creek sewershed incorporated in this Consent Decree include substituting the Green Infrastructure Program in Appendix F to this Decree for the Piney Branch Storage Tunnel.

VI. <u>SELECTED CSO CONTROLS AND SCHEDULES</u>

DC Water agrees to and is ordered to implement the following Selected CSO Controls, which shall be operated in accordance with the NPDES Permit and shall have the minimum elements and capacities set forth below. Nothing herein shall be deemed to supersede the NPDES Permit and, in the event of a conflict, the NPDES Permit shall control.

A. Anacostia River Projects

DC Water shall plan, design, and Place in Operation the following projects to control CSO discharges to the Anacostia River, at any time up to, but no later than, the schedules set

forth below, and thereafter operate them.

13. DC Water commenced work required under the Facility Plan for the Anacostia River Projects on April 4, 2005. On September 18, 2008 DC Water submitted the Summary Report to EPA pursuant to Section X of the 2005 Consent Decree (EPA Approval of Plans and Submissions). EPA approved the Summary Report and detailed implementation schedule on July 10, 2010. Except for the milestones in this subsection VI.A (Anacostia River Projects), the deadlines in the detailed implementation schedule approved on July 10, 2010, shall serve to track and report progress, but shall not be enforceable obligations of this Consent Decree.

14. Rehabilitation of Main, "O" Street, and Eastside Pumping Stations. DC Water has certified that these projects have been completed pursuant to the requirements of the Partial Consent Decree.

15. Separate Fort Stanton Drainage Area (Outfall 006). On April 1, 2010, DC Water certified that it had separated the combined sewer area tributary to CSO Outfall 006 on the east side of the Anacostia River, eliminating it as a CSO outfall.

16. **Storage/Conveyance Tunnel from Blue Plains to CSO 019.** DC Water shall construct a Storage/Conveyance Tunnel from Blue Plains to CSO 019 which shall store and convey combined sewer flow from the Main and O Street Pumping Station site and other CSOs along the Anacostia River in accordance with DC Water's NPDES Permit. This tunnel will be designed and operated to provide CSO storage and conveyance for CSO Outfalls 005, 007, 009, 010, 011, 011a, 012, 013, 014, 015, 016, 017, 018, and 019 on the Anacostia River. The storage capacity of the tunnel shall be at least 105 million gallons. The location of the tunnel shall be finalized during final design but its approximate location is depicted in the Summary Report. After the tunnel and its appurtenances are Placed in Operation, discharges to the Northeast

Boundary Facility may be discontinued and the Facility may be abandoned or demolished in accordance with applicable law. After the tunnel is Placed in Operation, in the event of weather causing the tunnel to be used for storage, DC Water shall dewater the tunnel to the CSS as soon as practicable, but in no event longer than 59 hours from the end of the last rainfall event, and shall convey the contents of the tunnel to Blue Plains for treatment in accordance with its NPDES permit. DC Water shall plan, design, construct, and Place in Operation the tunnel at any time up to, but no later than, the following schedule:

- a. Award Contract for Detailed Design: Completed
- b. Award Contract for Construction: Completed
- c. Place in Operation: March 23, 2018

17. **Poplar Point Pumping Station.** Under the Partial Consent Decree, DC Water is required to make certain interim improvements to the existing Poplar Point Pumping Station. In addition, DC Water shall replace the existing Poplar Point Pumping Station with a new pumping station, which shall have a firm pumping capacity of not less than 45 MGD. DC Water shall design, construct and Place in Operation the new pumping station at any time up to, but no later than, the following schedule:

- a. Award Contract for Detailed Design: Completed
- b. Award Contract for Construction: Completed
- c. Place in Operation: March 23, 2018

18. Northeast Boundary Storage/Conveyance Tunnels. DC Water shall construct:

a Storage/Conveyance Tunnel generally in the Northeast Boundary area, and (2) a Branch

Tunnel from the Storage/Conveyance Tunnel in the area of First Street NW and Rhode Island
Avenue. The purpose of these tunnels is to provide additional storage and conveyance for

combined sewer flow and to relieve street and basement flooding in the Northeast Boundary area. The tunnels shall capture and store the combined sewer flow, in accordance with DC Water's NPDES permit. After the tunnels are Placed in Operation, in the event of wet weather causing the tunnels to be used for storage, DC Water shall dewater the tunnels to the CSS as soon as practicable, but in no event longer than 59 hours from the end of the last rainfall event, and shall convey the contents of the tunnels to Blue Plains for treatment in accordance with DC Water's NPDES permit. The sum of the storage capacities of the Storage/Conveyance Tunnel from Blue Plains to CSO 019 and the Northeast Boundary Storage/Conveyance Tunnels shall be at least 157 million gallons. The locations of the tunnels will be finalized during final design but their approximate locations are depicted in the Summary Report. DC Water shall design, construct and Place in Operation the tunnels at any time up to, but no later than, the following schedule:

- a. Award Contract for Detailed Design: January 2, 2016
- b. Award Contract for Construction: March 23, 2020
- c. Place in Operation: March 23, 2025

19. **M Street (CSO 016 and CSO 017) and 018 Diversion Sewers.** DC Water shall consolidate and direct all combined sewer flow from Outfalls 016, 017 and 018 in the vicinity of the Anacostia Marina to the Storage/Conveyance Tunnel from Blue Plains to CSO 019 by way of diversion sewers, thus eliminating Outfalls 016, 017 and 018 except in those rare cases where use of those outfalls is required to isolate the tunnels or their appurtenances for service or repair. DC Water shall consolidate these outfalls at any time up to, but no later than, the following schedule:

a. Award Contract for Detailed Design: Completed

- b. Award Contract for Construction: Completed
- c. Place in Operation: March 23, 2018

B. Potomac River Projects

DC Water shall plan, design, construct, and Place in Operation the following projects on the Potomac River to control CSO discharges to that river, at any time up to, but no later than, the schedules set forth below, and thereafter to operate them.

20. DC Water shall start the Facility Plan for the Potomac Storage Tunnel and the Potomac Tunnel Dewatering Pumping Station no later than January 1, 2017. No later than December 31, 2018, DC Water shall submit to EPA pursuant to Section X (EPA Approval of Plans and Submissions) a summary report and detailed implementation schedule for the Potomac Storage Tunnel. That detailed implementation schedule shall set forth anticipated completion dates for stages of work and shall include appropriate deadlines for filing all applications for all permits that DC Water knows will be necessary, and dates for notices to proceed with work and construction starts. Except for the milestones in this subsection VI.B (Potomac River Projects), the deadlines in the detailed implementation schedule that is submitted no later than December 31, 2018, shall serve to track and report progress and shall not be enforceable obligations of this Consent Decree.

21. **Rehabilitation of the Existing Potomac Pumping Station**. The existing Potomac Pumping Station is being rehabilitated pursuant to the Partial Consent Decree in this consolidated action.

22. **Potomac Storage Tunnel.** DC Water shall construct a Potomac Storage/Conveyance Tunnel which shall store combined sewer flow from CSO Outfalls 020, 021, 022, and 024 in accordance with DC Water's NPDES Permit. The storage capacity of the tunnel will be at least thirty (30) million gallons. The location of the tunnel will be finalized

during facility planning and design but its approximate location is depicted in **Appendix E** to this Decree. The tunnel will be dewatered by gravity to the Blue Plains Tunnel. After the tunnel is Placed in Operation, in the event of wet weather causing the tunnel to be used for storage, DC Water shall dewater the tunnel as soon as practicable, but in no event longer than 59 hours, and will convey the contents of the tunnel to Blue Plains for treatment in accordance with DC Water's NPDES permit. DC Water will design, construct and Place into Operation the tunnel at any time up to, but no later than, the following schedule:

- a. Award Contract for Design: July 1, 2021
- b. Award Contract for Construction: September 30, 2023
- c. Place in Operation: March 23, 2030

23. **CSO Outfall Separation.** DC Water shall separate the CSS tributary to CSO Outfalls 025 and 026 and eliminate them as CSO outfalls at any time up to, but no later than, the following schedule:

- a. Award Contract for Detailed Design: March 23, 2019
- b. Award Contract for Construction: March 23, 2021
- c. Place in Operation: March 23, 2023

24. Environmental Impact Statement for the Potomac Storage Tunnel. DC

Water has certified that it has awarded a contract for preparation of the Environmental Impact Statement ("EIS") required by the National Park Service for the Potomac Storage Tunnel. DC Water shall proceed to complete preparation of the EIS in accordance with the requirements of the National Environmental Policy Act and applicable National Park Service regulations.

25. **Green Infrastructure Program.** DC Water shall implement the Green Infrastructure Program for the Potomac sewershed in accordance with the requirements and

schedules in Appendix F to this Decree.

C. Rock Creek Projects

26. Green Infrastructure Program. DC Water shall implement the Green Infrastructure Program for the Rock Creek sewershed in accordance with the requirements and schedules in Appendix F to this Decree.

27. **CSO Outfall Separation.** DC Water has certified pursuant to the Partial Consent Decree that it has separated the Luzon Valley CSS tributary to CSO Outfall 059. DC Water has also certified that it has separated the combined sewer areas tributary to CSO outfalls 031, 037, 053 and 058, and that the separation has eliminated them as CSO outfalls.

28. Monitoring at CSO Outfalls 033, 036, 047 and 057. DC Water represents that it has conducted hydraulic monitoring at CSO Outfalls 033, 036, 047 and 057 to obtain data to further characterize the overflows on Rock Creek, including their frequency and volume. DC Water submitted its monitoring data to EPA on April 15, 2005, and EPA approved the data on November 23, 2005. Subsequently, DC Water submitted its plan for controlling CSOs 033, 036, 047 and 057 on May 19, 2006 in a report titled *Control Plan: Rock Creek CSO Outfall Nos. 033.* 036, 047 and 057, Final, May 2006 ("Control Plan"). EPA approved the Control Plan on October 4, 2007. The Control Plan calls for diversion structure improvements and sewer construction to control CSOs 033, 036, and 057. Based on the monitoring, the Control Plan determined that CSO 047 was not predicted to overflow in the average year and that no additional controls were required. The location, sizing, and extent of improvements were finalized during final design. DC Water shall plan, design, construct, and Place in Operation the measures in the Control Plan at any time up to, but no later than, the following schedule:

a. Award Contract for Detailed Design: Completed

b. Award Contract for Construction: Completed

c. Place in Operation: Completed

29. **Piney Branch Diversion Structure Improvements.** DC Water shall modify

diversion Structure No. 70 at Piney Branch to improve diversions to the interceptor system at any time up to, but no later than, the following schedule:

- a. Award Contract for Detailed Design: March 23, 2016
- b. Award Contract for Construction: March 23, 2018
- c. Place in Operation: March 23, 2020

D. Blue Plains Wastewater Treatment Plant Projects

DC Water shall plan, design, construct, Place in Operation and operate the following projects at Blue Plains, at any time up to, but no later than, the schedules set forth below.

30. Blue Plains Tunnel Dewatering Pumping Station ("TDPS") and Enhanced Clarification Facility ("ECF"). The locations of the ECF and TDPS will be finalized during the final design. Their approximate location is depicted in the Summary Report. DC Water shall design, construct, and Place in Operation the TDPS and ECF at Blue Plains at any time up to, but no later than, the following schedule:

- a. Award Contract for Detailed Design: Completed
- b. Award Contract for Construction: Completed
- c. Place in Operation: March 23, 2018

E. Public Notification

31. A visual notification system shall be installed as part of the construction of the tunnel storage projects for the Anacostia River, the Potomac River and for Rock Creek. The system shall be installed at a minimum of three locations on each receiving water at public access locations. The system shall be designed to notify the public of the occurrence of overflows based on flow monitoring at representative CSO outfalls on each receiving water. The

system shall comprise a series of colored lights, flags or pendants that shall operate as follows:

a. Color A shall be displayed as long as flow is detected from the representative outfall;

b. Color B shall be displayed for 24 hours after flow is no longer detected from the representative outfall;

c. When operational, the visual notification system shall be described and explained on DC Water's web site.

32. DC Water shall finalize the details of the public notification system (e.g., selection of representative outfalls, locations, warning devices, and colors) during Facility Planning for each receiving water. DC Water shall submit its plan with the final details to EPA for approval pursuant to Section X (EPA Approval of Plans and Submissions).

VII. MODIFICATIONS TO SELECTED CSO CONTROLS AND SCHEDULES

33. DC Water agrees that the original 20 year implementation schedule and the work set forth in Section VI of the 2005 Consent Decree (Selected CSO Controls and Schedules) remain feasible and equitable, based on current information, assumptions and financial and other projections. Some of the information originally available to DC Water and its original assumptions and projections are set forth in, <u>inter alia</u>, the LTCP appended at **Appendix A**. DC Water's original financial assumptions and projections for the 20 year implementation schedule are set forth in, <u>inter alia</u>, **Appendix B**.

34. The Parties recognize that the information currently available to DC Water as well as DC Water's current assumptions and projections may change during implementation of the Selected CSO Controls. The schedule and/or the Selected CSO Controls in Section VI (Selected CSO Controls and Schedules) may be modified based on a significant change in the information currently available to DC Water, or in DC Water's current assumptions or

projections, whether or not such change is anticipated, that renders the Consent Decree no longer feasible and equitable. Unless the Parties otherwise agree, a request for modification shall not relieve DC Water of its obligations pursuant to Section VI (Selected CSO Controls and Schedules) and DC Water shall continue with implementation of the Selected CSO Controls until the request for modification is either agreed to by the Parties, approved by the Court, or ruled on by the Court under Section XXII (Modification). Any dispute as to whether or not implementation of the Selected CSO Controls should continue during the pendency of the modification request shall not be subject to judicial review or to dispute resolution.

35. The United States on behalf of EPA has accepted the Selected CSO Controls and the 20 year schedule. **Appendices A, B, D and E** are not stipulations, however, and the United States reserves its right to disagree with or to contest particular statements or facts contained therein. In the event that DC Water seeks a modification to extend the schedule based upon a significant increase in costs or other changes in financial circumstances, DC Water shall provide to EPA an update of the information contained in **Appendix B** and, at EPA's request, an update of the key financial variables listed at **Appendix C**.

36. The failure of DC Water and/or the District to seek, approve, or enact timely and adequate rate changes or to obtain bond or other financing to implement the work according to the schedule contained herein based on current information, assumptions and projections shall not constitute a significant change in circumstances under this Section nor shall such failure by itself justify any change in or reassessment of the interim milestones or the 20 year schedule in this Decree.

37. <u>Grant Funding</u>. The schedules contained herein assume no federal appropriations, grants, or funding from sources other than DC Water for performance of the

work described in Section VI (Selected CSO Controls and Schedules). In the event that DC Water receives grant funding from federal or other sources for such work, it shall report to EPA in writing the source, amount, and timing of any such grant funding when it learns that it will be appropriated or otherwise received. DC Water has the option but is not required to accelerate the schedule contained in Section VI (Selected CSO Controls and Schedules) based on grant funding.

38. Modifications made pursuant to this Section shall follow the procedures set forth in Section XXII (Modification).

39. In the event that DC Water, after consultation with the District, requests a modification to the schedule or to the Selected CSO Controls, and the United States does not agree to the proposed modification, DC Water and/or the District may invoke the dispute resolution procedures of Section XIV (Dispute Resolution).

40. If DC Water, after consultation with the District, requests a modification because it has decided that it needs to rebid a contract to construct a project, and if DC Water has made best efforts to communicate with the appropriate personnel at EPA Region 3 to obtain a response to a request for modification and has promptly responded to any requests for information from EPA Region 3 related to the requested modification, but EPA does not act on the request for modification within sixty (60) days after receiving the modification request, DC Water may initiate informal dispute resolution and issue a notice of the dispute under the dispute resolution procedures. For all other requests for modification, if DC Water has made best efforts to communicate with the appropriate personnel at EPA Region 3 to obtain a response to a request for modification, and has promptly responded to any requests for information from EPA Region 3 related to the requested modification, but EPA Region 3 to obtain a response to a request for modification, and has promptly responded to any requests for information from EPA Region 3 related to the requested modification, but EPA does not act on the request for modification

within one hundred twenty (120) days after receiving the modification request, DC Water may initiate informal dispute resolution and issue a notice of the dispute under the dispute resolution procedures.

41. Compliance with the terms of this Decree is not conditioned upon the receipt of federal or state grant funds and DC Water's failure to comply is not excused by the lack of federal or state grant funds, or by the processing of any applications for the same, subject solely to a <u>force majeure</u> event due to the Anti-Deficiency Act provisions in Section XIII (Force Majeure).

VIII. <u>CONTROL SYSTEM COMPLIANCE AND POST-CONSTRUCTION</u> <u>MONITORING</u>

A. Individual Construction Project Certification.

42. Within sixty (60) days of Placing in Operation each project required under Section VI (Selected CSO Controls and Schedules), DC Water shall certify under Section XX (Certification of Submissions) that such project has been designed, constructed and will be operated in accordance with the terms of this Consent Decree and its NPDES permit.

B. Post-construction monitoring.

43. When the Selected Controls set forth in Section VI (Selected CSO Controls and Schedules) have been Placed in Operation, DC Water shall comply with the post-construction monitoring program set forth in its NPDES permit.

44. Following the Effective Date of the First Amendment to the Consent Decree, DC Water shall include with its next application for NPDES permit renewal proposed revisions to the post-construction monitoring program to reflect the modifications to the Selected CSO Controls for the Potomac River and Rock Creek.

IX. LOW IMPACT DEVELOPMENT RETROFIT

45. DC Water shall promote LIDR in the District of Columbia by performing projects as set forth in this Section. Such projects shall constitute additional work that DC Water agrees to perform in addition to the injunctive relief set forth in Section VI (Selected CSO Controls and Schedules).

46. As set forth in the LTCP, DC Water shall incorporate LIDR techniques into new construction or reconstruction on DC Water facilities for demonstration projects up to a total expenditure of \$3 million and shall maintain the LIDR projects for at least five (5) years after each project is Placed into Operation. DC Water shall monitor such projects to obtain data regarding the effectiveness of LIDR in reducing run-off reaching combined sewers and surface waters. These LIDR projects shall be in addition to those constructed as a Supplemental Environmental Project or financed as a Citizen Environmental Project pursuant to the Partial Consent Decree.

47. DC Water submitted a plan to EPA for approval and a schedule for implementing and monitoring LIDR on its own property, which plan and schedule have been approved by EPA. DC Water Placed in Operation all LIDR projects by March 18, 2014. DC Water shall monitor the LIDR projects for twelve (12) months after Placing in Operation all LIDR facilities.

X. EPA APPROVAL OF PLANS AND SUBMISSIONS

48. After review of any plan, report, or other item that is required to be submitted pursuant to this Consent Decree (with the exception of requests for modification pursuant to Section VII (Modifications to Selected CSO Controls and Schedules)), EPA shall in writing: (a) approve the submission; (b) approve the submission upon specified conditions; (c) approve part of the submission and disapprove the remainder; or (d) disapprove the submission.

49. If the submission is approved, DC Water shall take all actions required by the plan, report, or other item, as approved. If the submission is conditionally approved or approved

only in part, DC Water shall, upon written direction of EPA, take all actions required by the approved plan, report, or other item that EPA determines are technically severable from any disapproved portions, subject to DC Water's right to dispute only the specified conditions or the disapproved portions, under Section XIV (Dispute Resolution).

50. If the submission is disapproved in whole or in part, DC Water shall, within 45 days or such other time as the Parties agree in writing, correct all deficiencies and resubmit the plan, report, or other item, or disapproved portion thereof, for approval. Any Stipulated Penalties applicable to the original submission, as provided in Section XII (Stipulated Penalties), shall accrue during the 45-day period or other specified period, but shall not be payable unless the resubmission is untimely or is disapproved in whole or in part; provided that, if the original submission was so deficient as to constitute a material breach of DC Water's obligations under this Decree, the Stipulated Penalties applicable to the original submission.

51. If a resubmitted plan, report, or other item, or portion thereof, is disapproved in whole or in part, EPA may again require DC Water to correct any deficiencies, in accordance with the preceding Paragraphs of this Section, subject to DC Water's right to invoke Dispute Resolution and the right of EPA to seek Stipulated Penalties, as provided in the preceding Paragraphs of this Section.

XI. <u>REPORTING</u>

52. Progress reports are to be provided at quarterly intervals for all milestone events one year or longer in duration. Each progress report shall summarize the status and progress of work required for completion of the next milestone and the impact of any delays on completion of said milestone, and shall be submitted on the 28th day of the month following each calendar quarter.

Case 1:00-cv-00183-TFH Document 124 Filed 01/15/16 Page 31 of 58

Consolidated Civil Action No. 1:00CV00183TFH

53. Beginning with the first CSO Quarterly Report due after the Effective Date of the First Amendment to the Consent Decree, and for every calendar quarter thereafter until this Consent Decree terminates in accordance with Section XXVI (Termination), DC Water shall submit written status reports to U.S. EPA, certified pursuant to Section XX (Certification of Submissions), and post them on the DC Water website. In each report, DC Water shall provide the following:

a. a statement setting forth the deadlines and other terms that DC Water is required by this Consent Decree to meet since the date of the last quarterly statement, whether and to what extent DC Water has met these requirements, and the reasons for any noncompliance;

b. a statement tracking DC Water's progress against the detailed implementation schedules required to be submitted under Section VI (Selected CSO Controls and Schedules) upon the completion of Facility Planning for each receiving water, whether there have been any delays, the reasons for the delays, and the actions DC Water is taking or intends to take to overcome the delays.

c. a general description of the work completed within the three-month period, and a projection of work to be performed pursuant to this Consent Decree during the next threemonth period. Notification to U.S. EPA of any anticipated delay shall not, by itself, excuse the delay.

XII. <u>STIPULATED PENALTIES</u>

54. DC Water shall be liable for stipulated penalties for the failure to satisfactorily achieve any deadline for the start of Facility Planning, submission of a detailed implementation schedule and summary report on Facility Planning, Award of Contract for Detailed Design and the Award of Contract for Construction in Section VI (Selected CSO Controls and Schedules), as

follows:

Period of Noncompliance	Penalty Per Day Per Violation
1 st to 30 th Day	\$ 500
31 st to 59 th Day	\$ 1,000
60 th day until submitted	\$ 1,500

55. DC Water shall be liable for stipulated penalties for the failure to satisfactorily

Place in Operation any of the required projects by the final deadline set forth for that project in

the schedules in Section VI (Selected CSO Controls and Schedules), as follows:

Period of Noncompliance	Penalty Per Day Per Violation
1 st to 30 th Day	\$ 1,000
31 st to 59 th Day	\$ 2,000
After 60 Days	\$ 5,000

56. DC Water shall be liable for stipulated penalties for each failure to properly

perform the CSO monitoring required in its NPDES Permit after the Selected Controls are Placed

in Operation, as follows:

Period of Noncompliance	Penalty Per Day Per Violation
1 st to 30 th Day	\$ 1,000
31 st to 59 th Day	\$ 2,000
60 th day until submitted	\$ 2,500

57. DC Water shall be liable for stipulated penalties for failure to timely submit any

progress or completion report required in Section XI (Reporting), as follows:

Period of Noncompliance	Penalty Per Day Per Violation
1 st to 30 th Day	\$ 500
31 st to 59 th Day	\$ 1,000
60 th day until submitted	\$ 2,000

58. Other Violations: If DC Water fails to comply with a requirement or provision of

this Decree not expressly listed above, it shall be liable for stipulated penalties as follows:

Period of Noncompliance	Penalty Per Day Per Violation
1 st to 30 th Day	\$ 500
31 st to 59 th Day	\$ 1,000
60 th day until submitted	\$ 2,000

59. <u>General Provisions</u>. Stipulated civil penalties shall automatically begin to accrue on the first day DC Water fails to meet any of the schedules required by this Consent Decree or to satisfy any obligation or requirement of this Consent Decree and shall continue to accrue each day until DC Water achieves compliance with such schedule, obligation or requirement; provided, however, that if DC Water submits an appropriately documented request for modification under Section XXII (Modification) 180 days prior to an affected deadline or compliance date, and EPA does not act on such request for modification prior to the deadline or compliance date, stipulated penalties shall not accrue for DC Water's failure to satisfy the deadline or compliance date until EPA's approval or disapproval. This provision shall not apply if DC Water does not have a reasonable basis to make the request for modification or if the request is made for purposes of delay. In the event EPA approves or disapproves DC Water's request for modification after passage of the affected deadline or compliance date, stipulated penalties shall begin to accrue from the time EPA acts on the request for modification.

60. <u>Failure to Meet Award of Construction Contract Deadlines Due to Rebidding</u>. If DC Water elects to rebid a construction contract for a project described in Section VI (Selected CSO Controls and Schedules), it may request a modification under Section VII (Modifications to Selected CSO Controls and Schedules). In the alternative, DC Water may rebid and elect to have any stipulated penalties for failure to meet the Award of Construction Contract deadline due and owing but to defer their payment. If DC Water meets its deadline for Placing in Operation the specific project for which penalties were deferred, stipulated penalties for failure to meet the deadline for Award of Construction Contract will be excused. If DC Water fails to meet the deadline for Placing in Operation the specific project for which penalties were deferred, stipulated penalties for the failure to meet both the Award of Construction Contract and the

Placing in Operation deadlines will be due and payable on demand by the United States. When DC Water elects a deferral of stipulated penalties for failure to meet an Award of Construction deadline due to rebidding a project, it shall give written notice to EPA that it intends to rebid the project and to defer stipulated penalties. When it awards the contract for construction of that project, DC Water shall so notify EPA and advise it in writing of the amount of stipulated penalties accrued pursuant to Section XII (Stipulated Penalties) that are due and owing but deferred.

61. Stipulated civil penalties shall be paid within thirty (30) days of the date of a demand for payment of stipulated civil penalties for any non-compliance with any of the schedules of performance or requirements set forth in this Consent Decree.

62. In the event that a stipulated penalty is not paid according to the instructions in a written demand from the United States, the stipulated civil penalty shall be payable with interest from the original due date to the date of payment, at the statutory judgment rate set forth at 28 U.S.C. § 1961(a).

63. Stipulated civil penalties shall be paid electronically or by submitting a certified or cashier's check payable to "Treasurer, the United States of America", and tendered to the United States Attorney for the District of Columbia. Simultaneously, DC Water shall send copies of the certified or cashier's check, together with a letter describing the basis for the penalties, to Chief, Environmental Enforcement Section, United States Department of Justice, Post Office Box 7611, Ben Franklin Station, Washington, D.C. 20044, and to Section Chief, Compliance and Enforcement Branch, Water Protection Division, US EPA Region 3, 1650 Arch Street, Philadelphia, PA 19103. The transmittal letter shall reference the caption, the civil action number, and DOJ Number 90-5-1-1-07137.

Case 1:00-cv-00183-TFH Document 124 Filed 01/15/16 Page 35 of 58

Consolidated Civil Action No. 1:00CV00183TFH

64. Payment of stipulated civil penalties as set forth above shall be in addition to any other rights or remedies which may be available to the United States or its agencies by reason of DC Water's failure to comply with the requirements of this Consent Decree and all applicable Federal, state or local laws, regulations, wastewater discharge permit(s) and all other applicable permits. Where a violation of this Consent Decree is also a violation of such laws, regulations, or permits, DC Water shall be allowed a credit, in the amount of any Stipulated Penalties paid, as a set-off against any statutory penalties imposed for such violation.

65. If DC Water invokes dispute resolution and the Court resolves the dispute against DC Water, stipulated penalties which have accrued during the pendency of the dispute shall be payable, as set forth herein, upon resolution of the dispute; provided, however, that in the event that the Director of the Water Protection Division requires more than sixty (60) days to issue a final agency decision concerning the dispute, DC Water shall be liable only for sixty (60) days of stipulated penalties for the period from submission of the final Statements of Position or written Reply until issuance of the final agency decision, as set forth in Section XIV (Dispute Resolution). Stipulated penalties shall begin to accrue again upon issuance of the final agency decision.

XIII. <u>FORCE MAJEURE</u>

66. "Force Majeure" for the purposes of this Consent Decree is defined as an event arising from causes beyond the control of DC Water or the control of any entity controlled by DC Water, including its consultants and contractors, which delays or prevents the performance of any obligation under this Consent Decree. Nothing in this Section is intended to relieve DC Water of its duty to use due diligence to complete the requirements of this Consent Decree in a timely manner or of DC Water's obligation to meet all discharge limitations and other obligations contained in DC Water's NPDES Permit. Unanticipated or increased costs or

changed financial circumstances are not <u>Force Majeure</u> events, except as provided in Paragraph 68 (Anti-Deficiency Act Events) below, although in certain instances they may constitute the basis for a request for modification pursuant to Section VII (Modifications to Selected CSO Controls and Schedules).

67. **Permitting:** Failure to apply for a required permit or approval, or to provide in a timely manner all information required to obtain a permit or approval necessary to meet the requirements of this Consent Decree, are not <u>Force Majeure</u> events. However, failure of a permitting authority to issue a necessary permit in a timely fashion is an event of <u>Force Majeure</u> where the failure of the permitting authority to act is beyond the control of DC Water and DC Water demonstrates that it has taken all steps available to it to obtain the necessary permit, including but not limited to:

a. Promptly providing reasonably known permitting authorities with copies of this Consent Decree, when lodged, as well as briefing each such authority, both orally and with written materials if necessary, on the projects and schedules contained therein in order to coordinate permitting submittals and approvals;

b. submitting a complete permit application within two (2) months of the date identified in the detailed implementation schedule to apply for permits that are known to be required, and in a prompt fashion for those permits not known to be required or previously identified in the schedule;

c. responding to requests for additional information by the permitting authority in a timely fashion;

d. making regular inquiry, approximately every 45 days, both verbally and in writing, with the permitting authority after initial or supplemental permit filings, to determine the

status of the permit application;

e. seeking relief from higher management officials within the permitting authority where permit processing delays threaten to cause noncompliance with any deadline in this decree;

f. accepting lawful permit terms and conditions; and

g. prosecuting appeals of any unlawful terms and conditions imposed by the permitting authority in an expeditious fashion.

68. <u>Anti-Deficiency Act Events</u>: Nothing in this Decree shall be construed to require an expenditure, obligation or contract in violation of the Anti-Deficiency Act, 31 U.S.C. §§ 1341 <u>et seq</u>. Where an expenditure, obligation or contract is subject to the Anti-Deficiency Act, DC Water's obligations shall be subject to the availability of appropriated funds. In such case, DC Water must identify the portion of its budget related to implementation of this Consent Decree that is comprised of appropriated or other funds, and demonstrate why the unavailability of those appropriated or other funds will delay specific obligations.

69. To the extent made necessary by lack of appropriated funds, DC Water may obtain deferral of compliance with an obligation of this Consent Decree until its next annual budget cycle if, within sixty (60) days after DC Water knew or should have known of the event described in Paragraph 70 below, it provides in writing to EPA Region III a statement which shows the following:

a. That it included in its annual budget, which accompanies the District of Columbia budget submitted to the President for transmission to the Congress pursuant to Section 446 of the District of Columbia Home Rule Act, D.C. Code Sec. 1-204.46 (2001), sufficient money to carry out such objective;

b. That it made diligent efforts to obtain Congressional enactment of that part of the budget act;

c. That it expressly identified in the annual fiscal year adopted budget prepared for Congressional use such obligation (not necessarily to include reference to this Decree as such) together with the amount of money tied to performing such obligation; and

d. That Congress acted expressly to eliminate such amount of money or to reduce it below the level necessary to perform the obligation, or that Congress made an across the board reduction in DC Water's appropriation as shown in DC Water's adopted budget without expressly saving such obligation and the across the board reduction, as applied proportionately to the amount of money shown in the adopted budget for such obligation, left an insufficient amount to carry out that obligation.

70. <u>General Requirements:</u> When circumstances are occurring or have occurred which may delay the completion of any requirement of this Consent Decree, whether or not due to a <u>Force Majeure</u> event, DC Water shall so notify EPA, in writing, within fifteen (15) days after DC Water knew, or should have known, of the delay or anticipated delay. The notice shall describe in detail the basis for DC Water's contention that it experienced a <u>Force Majeure</u> delay, the anticipated length of the delay, the precise cause or causes of the delay, the measures taken or to be taken to prevent or minimize the delay, and the timetable by which those measures will be implemented. Failure to so notify the United States shall constitute a waiver of any claim of <u>Force Majeure</u> as to the event in question.

71. If the United States finds that a delay in performance is, or was, caused by a <u>Force Majeure</u> event, it shall extend the time for performance, in writing, for a period to compensate for the delay resulting from such event and stipulated penalties shall not be due for

such period. In proceedings on any dispute regarding a delay in performance, the dispute resolution provisions of Section XIV (Dispute Resolution) shall apply and DC Water shall have the burden of proving that the delay is, or was, caused by a <u>Force Majeure</u> event, and that the amount of additional time requested is necessary to compensate for that event.

72. Compliance with a requirement of this Consent Decree shall not by itself constitute compliance with any other requirement. An extension of one compliance date based on a particular event shall not automatically extend another compliance date or dates. DC Water shall make an individual showing of proof regarding the cause of each delayed incremental step or other requirement for which an extension is sought. DC Water may petition for the extension of more than one compliance date in a single request.

XIV. <u>DISPUTE RESOLUTION</u>

73. This Court shall retain jurisdiction for the purpose of adjudicating, in the manner provided by this Section, all disputes between DC Water and the United States that may arise under the provisions of this Consent Decree. Unless otherwise expressly provided in this Consent Decree, the dispute resolution procedures of this Section shall be the exclusive mechanism to resolve disputes arising under or with respect to this Consent Decree. However, the procedures set forth in this Section shall not apply to actions by the United States to enforce obligations of DC Water that have not been disputed in accordance with this Section.

74. Permit actions pursuant to 40 C.F.R. Part 124, including issuance, denials, and modifications, shall not be subject to this Consent Decree, but rather shall continue to be handled through the administrative and judicial procedures set forth in those regulations.

75. Any dispute which arises under or with respect to this Consent Decree shall in the first instance be the subject of informal negotiations between DC Water and the United States. Notice of the dispute shall be transmitted no later than fourteen (14) days from the date of

the circumstances giving rise to the dispute. The period for informal negotiations shall not exceed twenty (20) days from the date of receipt of the original notice of the dispute, unless DC Water and the United States otherwise agree in writing to extend that period.

76. If the informal negotiations are unsuccessful, the position of the United States shall control unless, within twenty (20) days after the conclusion of the informal negotiation period, DC Water invokes the formal dispute resolution procedures of this Section by serving on the United States a written Statement of Position on the matter in dispute, which shall set forth the nature of the dispute with a proposal for its resolution as well as any factual data, analysis or opinion supporting that position and any supporting documentation (including the Long Term Control Plan or portions thereof) relied upon.

77. Within thirty (30) days of the receipt of a Statement of Position, pursuant to this Section, the United States may serve on DC Water its own Statement of Position, which may include an alternate proposal for resolution of the dispute as well as any factual data, analysis, or opinion supporting that position and all supporting documentation (including the Long Term Control Plan or portions thereof) relied upon by the United States. Within 15 days after receipt of such Statement, DC Water may serve on the United States a written Reply.

78. <u>Matters Accorded Record Review</u>: With the exception of modification requests pursuant to Section VII (Modifications to Selected CSO Controls and Schedules), this Paragraph shall pertain to disputes subject to the procedures of this Section that concern the adequacy or nature of the work to be performed under Section VI (Selected CSO Controls and Schedules), or other matters that are accorded review on the administrative record under applicable principles of administrative law. For matters subject to this Paragraph, DC Water shall have the burden of showing that the position of the United States is arbitrary and capricious or otherwise not in

accordance with applicable law or this Consent Decree. Plaintiff shall compile an administrative record, which shall consist of the Statements of Position and supporting documentation relied upon (including the LTCP or portions thereof that the parties incorporated into their Statements) and other documents considered and relied upon by EPA in arriving at its final administrative decision. Where appropriate, EPA may allow DC Water, the District of Columbia, Citizen Plaintiffs, and/or other members of the public to make supplemental submissions. The Director of the Water Protection Division shall issue a written final administrative decision resolving the dispute based on the administrative record. Stipulated penalties for the period from submission of the final Statement of Position or written Reply until issuance of the final administrative decision shall accrue for no more than sixty (60) days, even if EPA issues the final administrative decision shall be effective in ten (10) days, unless DC Water moves for judicial review within ten (10) days of its receipt of the final agency decision.

79. <u>Modification Requests</u>: In the case of requests for modification of the Selected CSO Controls and/or schedules pursuant to Section VII (Modifications to Selected CSO Controls and Schedules), DC Water shall bear the burden of demonstrating that the requested modification should be approved in accordance with Section VII (Modifications to Selected CSO Controls and Schedules). EPA's final decision shall be binding on DC Water, unless within twenty (20) days of its receipt DC Water submits a modification request to the Court. If the Director of the Water Protection Division does not issue a final decision on a request for modification within one hundred twenty (120) days from the date that DC Water submits its Reply to the United States' Statement of Position, DC Water may elect to move in Court to modify the Consent Decree.

80. <u>Other Matters</u>: In the case of other matters not subject to Paragraphs 78 and 79

above, DC Water shall have the burden to demonstrate that its actions or positions were taken in accordance with the terms, conditions, requirements and objectives of this Consent Decree and the Clean Water Act. The Director of the Water Protection Division will issue a final decision resolving the dispute which will be binding on DC Water, unless within twenty (20) days of its receipt DC Water serves on the United States a motion for judicial review of the decision setting forth the matter in dispute, the efforts made to resolve it, the relief requested, and the schedule, if any, within which the dispute must be resolved to ensure orderly implementation of this Consent Decree. Stipulated penalties for the period from submission of the final Statement of Position or written Reply until issuance of the final administrative decision shall accrue for no more than sixty (60) days, even if EPA issues the final administrative decision after more than 60 days.

81. Where the dispute arises from DC Water's request for modification of the Selected CSO Controls and/or schedules pursuant to Section VII (Modifications to Selected CSO Controls and Schedules), the matter shall not be subject to the principles of record review in Paragraph 78. For other matters, if DC Water and the United States disagree as to whether the dispute should proceed under the principles of record review or not, DC Water shall follow the procedures determined by EPA to be applicable. Upon appeal, the Court shall determine which procedures are applicable in accordance with the standards set forth in this Section.

82. Submission of any matter to the Court for resolution shall not extend or stay any of the deadlines set forth in this Consent Decree unless the Parties agree to such extension in writing or the Court grants an order extending such deadline(s). Stipulated penalties with respect to the disputed matter shall continue to accrue but payment shall be stayed pending resolution of the dispute as provided in this Section. Notwithstanding the stay of payment, stipulated penalties shall accrue from the first day of noncompliance with any applicable provision of this Consent

Decree. In the event that DC Water does not prevail on the disputed issue, stipulated penalties shall be assessed and paid as provided in Section XII (Stipulated Penalties).

XV. <u>RIGHT OF ENTRY</u>

83. Commencing upon the date of lodging of this Consent Decree, U.S. EPA and its representatives, contractors, consultants, and attorneys shall have the right of entry into and upon the premises of DC Water at all reasonable times, upon proper presentation of credentials, for the purposes of:

a. Monitoring the progress of activities required by this Consent Decree;

b. Verifying any data or information required to be submitted pursuant to this Consent Decree;

c. Obtaining samples and, upon request, splits of any samples taken by DC Water or its consultants. Upon request, DC Water will be provided with splits of all samples taken by the United States;

d. Inspecting and evaluating the CSO System;

e. Inspecting and reviewing any record required to be kept under the provisions of this Consent Decree or any NPDES Permit and the Clean Water Act; and

f. Otherwise assessing DC Water's compliance with this Consent Decree.

84. This Section XV (Right of Entry) in no way limits or affects any right of entry and inspection, or any other right otherwise held by the United States, U.S. EPA and any other governmental entity, pursuant to applicable federal or state laws, regulations.

85. DC Water reserves the right to request the laboratory analytical results of samples taken from the CSS by the United States during the term of this Consent Decree, and any non-privileged reports prepared using such results.

XVI. NOT A PERMIT/COMPLIANCE WITH OTHER STATUTES/REGULATIONS

Case 1:00-cv-00183-TFH Document 124 Filed 01/15/16 Page 44 of 58

Consolidated Civil Action No. 1:00CV00183TFH

86. This Consent Decree is not and shall not be interpreted to be a permit or modification of any existing permit issued pursuant to Section 402 of the Act, 33 U.S.C. § 1342. This Consent Decree does not relieve DC Water of any obligation to apply for, obtain and comply with the requirements of any new or existing NPDES permit or to comply with any federal, state or local laws or regulations, including, but not limited to its obligations to obtain a permit for its wastewater treatment and collection system or facilities and to comply with the requirements of any NPDES permit or with any other applicable federal or state law or regulation. Any new permit, or modification of existing permits, must be complied with in accordance with federal and state laws and regulations.

XVII. <u>FAILURE OF COMPLIANCE</u>

87. The United States does not, by its consent to the entry of this Consent Decree, warrant or aver in any manner that DC Water's complete compliance with this Consent Decree will result in compliance with the provisions of the Clean Water Act, 33 U.S.C. §§ 1251 <u>et seq.</u>, or with DC Water's NPDES permit. Notwithstanding EPA's review or approval of any Scope of Work, report, or plans and specifications, pursuant to this Consent Decree, DC Water shall remain solely responsible for any non-compliance with the terms of this Consent Decree, all applicable permits, the Clean Water Act, and regulations promulgated thereunder. The pendency or outcome of any proceeding concerning issuance, reissuance, or modification of any permit shall neither affect nor postpone DC Water's duties and obligations as set forth in this Consent Decree.

XVIII. EFFECT OF DECREE AND NON-WAIVER PROVISIONS

88. The Parties agree that this Consent Decree resolves the civil claims for violation of water quality standards and for long-term injunctive relief (Claim One) alleged in the Complaint filed by the United States through the date of lodging of this Decree.

Case 1:00-cv-00183-TFH Document 124 Filed 01/15/16 Page 45 of 58

Consolidated Civil Action No. 1:00CV00183TFH

89. The Consent Decree in no way affects or relieves Settling Defendants of any responsibility to comply with any federal, state, or local law or regulation.

90. The Parties agree that DC Water is responsible for achieving and maintaining complete compliance with all applicable federal and state laws, regulations, and permits, and that compliance with this Consent Decree shall be no defense to any actions commenced pursuant to said laws, regulations, or permits.

91. The United States reserves the right to file a civil action for statutory penalties or injunctive relief against DC Water for any violations of the Clean Water Act by DC Water which occur after the date of lodging of this Consent Decree and any such violations occurring prior to that date that are not specifically alleged as Claims for Relief in the Complaints.

92. This Consent Decree does not limit or affect the rights of DC Water, the District of Columbia, or the United States as against any third parties which are not parties to this Consent Decree.

93. The Parties reserve any and all legal and equitable remedies available to enforce the provisions of this Consent Decree. This Consent Decree shall not limit any authority of EPA under any applicable statute, including the authority to seek information from DC Water or to seek access to the property of DC Water, nor shall anything in this Consent Decree be construed to limit the authority of the United States to undertake any action against any person, including DC Water, in response to conditions that may present an imminent and substantial endangerment to the environment or the public health or welfare.

94. Obligations of DC Water under the provisions of this Consent Decree to perform duties scheduled to occur after the date of lodging, but prior to the Effective Date of the First Amendment to the Consent Decree, shall be legally enforceable from the date of lodging of this

Consent Decree. Liability for stipulated penalties, if applicable, shall accrue for violation of such obligations as of the date of violation and payment of such stipulated penalties may be demanded by the United States upon or after the Effective Date of the First Amendment to the Consent Decree.

95. The United States reserves the right to file a criminal action for statutory penalties or other criminal relief against DC Water for any violations by DC Water of the Clean Water Act or other applicable federal statutes.

96. It is the intent of the Parties hereto that the clauses hereof are severable, and should any clause(s) be declared by a court of competent jurisdiction to be invalid and unenforceable, the remaining clauses shall remain in full force and effect.

97. The United States reserves all remedies available to it for violations of Federal, State and local law.

XIX. COSTS OF SUIT

98. The Parties shall bear their own costs and attorney's fees with respect to this action and to matters related to this Consent Decree.

XX. CERTIFICATION OF SUBMISSIONS

99. DC Water shall maintain copies of any underlying research and data in its possession, custody or control for any and all documents, scope of work, reports, plans and specifications, or permits submitted to EPA pursuant to this Consent Decree for a period of five (5) years, except that DC Water shall not be required to maintain copies of drafts of documents, scope of work, reports, plans and specifications, reports or permits. DC Water shall require any independent contractor implementing this Consent Decree to also retain such materials for a period of five (5) years. DC Water shall submit such supporting documents to EPA upon request. DC Water shall also submit to EPA upon request any other documents that relate to or discuss

the operation, maintenance, repair, or construction of the CSO system (or any portion thereof), or that relate to or discuss the number, frequency, volume, quality or environmental impact of CSO discharges. In all notices, documents or reports submitted to EPA pursuant to this Consent Decree, a senior management official of DC Water shall sign and certify such notices, documents and reports as follows:

> I certify under penalty of law that this document and all attachments were prepared under my direction or supervision in accordance with a system designed to ensure that qualified personnel properly gather and evaluate the information submitted. Based on my inquiry of the person or persons who manage the system, or those persons directly responsible for gathering the information submitted is, to the best of my knowledge and belief, true, accurate and complete. I am aware that there are significant penalties for submitting false information, including the possibility of fine and imprisonment.

XXI. FORM OF NOTICE

100. Unless otherwise specified within the terms of this Consent Decree, all reports,

notices, or any other written communications required to be submitted under this Consent Decree

shall be sent to the respective parties at the following addresses:

As to the United States:

Department of Justice

Chief, Environmental Enforcement Section Environment and Natural Resources Division U.S. Department of Justice Post Office Box 7611, Ben Franklin Station Washington, DC 20044 Reference DOJ Case No. 90-5-1-1-07137

United States Attorney District of Columbia Judiciary Center 555 Fifth Street NW Washington, DC 20530

<u>EPA</u>

Director Water Enforcement Division Office of Regulatory Enforcement U.S. Environmental Protection Agency OECA-ORE-WED Ariel Rios Building 12th and Pennsylvania Ave, NW Mail Code 2243A Washington, DC 20004

Chief NPDES Branch (3WP42) Water Protection Division U.S. Environmental Protection Agency Region III 1650 Arch Street Philadelphia, PA 19103

Yvette Roundtree (3RC20) Office of Regional Counsel U.S. Environmental Protection Agency Region III 1650 Arch Street Philadelphia, PA 19103

As to DC Water:

George S. Hawkins or his successor General Manager District of Columbia Water and Sewer Authority 5000 Overlook Avenue, SW Washington, D.C. 20032

Deputy General Manager/Chief Enginner District of Columbia Water and Sewer Authority 5000 Overlook Avenue, SW Washington, D.C. 20032

As to the District:

The Attorney General of District of Columbia One Judiciary Square 441 Fourth Street NW Suite 600 South Washington, DC 20001

XXII. MODIFICATION

101. This Consent Decree contains the entire agreement of the Parties and shall not be modified by any prior oral or written agreement, representation or understanding. Prior drafts of this Consent Decree shall not be used in any action involving the interpretation or enforcement of this Consent Decree.

102. The non-material terms of this Consent Decree may be modified by a subsequent written agreement signed by all the Parties. If all the Parties agree to a material modification in writing, they may apply to the Court for approval thereof. If the Parties do not reach agreement on such material modification, the request for modification shall be subject to the dispute resolution procedures of this Decree. All material modifications shall be in writing and approved by the Court before they will be deemed effective.

103. In the event DC Water requests a material modification to the Selected CSO Controls and/or the schedule set forth in Section VI (Selected CSO Controls and Schedules), DC Water shall arrange for additional public participation prior to submitting the modification request to the United States. DC Water shall initially consult with EPA concerning the modification and the scope of public participation to be obtained by DC Water prior to submission of a formal request for modification from DC Water to EPA.

a. The proposed modification package shall be submitted to EPA and shall contain the following:

i. the basis for the modification and the supporting technical and regulatory justification (including if applicable the LTCP or pertinent portions thereof);

ii. any changes to the Selected CSO Controls and/or to the schedule in Section VI (Selected CSO Controls and Schedules), along with any supporting data;

iii. a demonstration of material compliance with any applicable requirements of the 1994 CSO Policy; and

iv. a demonstration that public participation has occurred.

b. If the United States, after consultation with the District of Columbia, agrees to the modification, the proposed changes to the Selected CSO Controls and/or the schedules shall be executed by appropriate officials on behalf of the United States, the District of Columbia, and DC Water and lodged with the Court for a period of public comment prior to entry. If the United States does not agree to the proposed modification, the matter shall be subject to the procedures of Section XIV (Dispute Resolution).

XXIII. <u>PUBLIC COMMENT</u>

104. The parties agree and acknowledge that final approval by the United States and entry of this Consent Decree is subject to the requirements of 28 C.F.R. § 50.7, which provides for notice of the lodging of this Consent Decree in the Federal Register, an opportunity for public comment, and consideration by the United States of any comments. This Paragraph does not create any rights exercisable by the Settling Defendants, and Settling Defendants shall not withdraw their consent to this Consent Decree between lodging and entry of this Consent Decree and hereby consents to entry of this Decree without further notice.

105. All information and documents submitted by Settling Defendants to U.S. EPA pursuant to this Consent shall be subject to public inspection, unless identified and supported as confidential by DC Water in accordance with 40 C.F.R. Part 2.

XXIV. CONTINUING JURISDICTION OF THE COURT

106. The Court shall retain jurisdiction to enforce the terms and conditions of this Consent Decree and to resolve disputes arising hereunder as may be necessary or appropriate for the construction, modification or execution of this Consent Decree.

XXV. <u>APPENDICES</u>

Appendix A is the Long Term Control Plan and its Appendices.

Appendix B contains DC Water's financial assumptions and projections that it sets forth as its basis for the 20 year implementation schedule in this Consent Decree.

Appendix C contains a list of key financial variables to be updated in the event of a request for modification due to changed financial circumstances pursuant to Section VII of the 2005 Consent Decree (Modifications to Selected CSO Controls and Schedules).

Appendix D contains the TN/Wet Weather Plan Summary Report.

Appendix E contains the Summary of Gray/Green and Green CSO Controls for the Potomac and Rock Creek Sewersheds.

Appendix F contains the Green Infrastructure Program for the Potomac and Rock Creek Sewersheds.

XXVI. <u>TERMINATION</u>

107. This Consent Decree shall terminate upon motion of the United States to the

Court after each of the following has occurred:

a. DC Water has Placed in Operation all of the construction projects required

under Section VI (Selected CSO Controls and Schedules);

b. DC Water has demonstrated that it has achieved and maintained compliance

with the water quality based CSO numerical effluent limitations and the performance standards

requiring that the Selected CSO Controls be implemented, operated and maintained as described

in DC Water's NPDES Permit for two years after the Selected CSO Controls are Placed in

Operation;

c. DC Water has satisfactorily implemented its LIDR projects and programs as required by Section IX (Low Impact Development Retrofit);

d. DC Water has paid all stipulated penalties and any other monetary

obligations due hereunder, and no penalties or other monetary obligations due hereunder are outstanding or owed to the United States; and

DC Water has certified completion to the United States, and the United e. States has not contested DC Water's completion or compliance.

The Consent Decree shall not terminate if, within 90 days of certification by DC 108. Water to the United States of compliance pursuant to this Section, the United States asserts in writing that full compliance has not been achieved, or seeks further specific information in order to evaluate DC Water's certification. If the United States disputes DC Water's full compliance, this Consent Decree shall remain in effect pending resolution of the dispute by the parties or the Court.

109. Notwithstanding Paragraph 108 above, if DC Water submits a certification to the United States that it has completed all the requirements in Paragraph 107 above, and the United States does not respond on or before 90 days, DC Water may file a motion to the Court seeking termination of this Consent Decree.

XXVII. **SIGNATORIES**

110. The Assistant Attorney General on behalf of the United States and the undersigned representatives of the Settling Defendants certify that they are fully authorized to enter into the terms and conditions of this Consent Decree and to execute and legally bind such party to this document.

Entered this _____ day of _____ ,2016

Judge, United States District

THE UNDERSIGNED PARTIES enter into this First Amendment to Consent Decree in the matter of Anacostia Watershed Society, et al., v. District of Columbia Water and Sewer Authority and the District of Columbia; and United States of America v. District of Columbia Water and Sewer Authority and the District of Columbia

FOR THE UNITED STATES OF AMERICA:

Dated

JOHN CRUDEN

Assistant Attorney General Environment and Natural Resources Division U.S. Department of Justice

3 27 15

Dated

10 fl

MARCELLO MOLLO Senior Attorney Environmental Enforcement Section Environment and Natural Resources Division U.S. Department of Justice P.O. Box 7611, Ben Franklin Station Washington, D.C. 20044 601 D Street NW Washington, D.C. 20004

Case 1:00-cv-00183-TFH Document 124 Filed 01/15/16 Page 54 of 58

Consolidated Civil Action No. 1:00CV00183TFH

THE UNDERSIGNED PARTIES enter into this First Amendment to Consent Decree in the matter of Anacostia Watershed Society, et al., v. District of Columbia Water and Sewer Authority and the District of Columbia; and United States of America v. District of Columbia Water and Sewer Authority and the District of Columbia

[RESERVED]

Case 1:00-cv-00183-TFH Document 124 Filed 01/15/16 Page 55 of 58

Consolidated Civil Action No. 1:00CV00183TFH

۲

THE UNDERSIGNED PARTIES enter into this First Amendment to Consent Decree in the matter of Anacostia Watershed Society, et al., v. District of Columbia Water and Sewer Authority and the District of Columbia; and United States of America v. District of Columbia Water and Sewer Authority and the District of Columbia

FOR THE UNITED STATES ENVIRONMENTAL PROTECTION AGENCY:

Dated

Dated

21/15

Dated

SHAWN M. GARVIN

Regional Administrator U.S. EPA Region III

MARY COE/ Acting Regional Counsel U.S. EPA Region III

YVETTE RØUNDTREE Senior Assistant Regional Counsel U.S. EPA Region III 1650 Arch Street Philadelphia, PA 19103

THE UNDERSIGNED PARTIES enter into this First Amendment to Consent Decree in the matter of Anacostia Watershed Society, et al., v. District of Columbia Water and Sewer Authority and the District of Columbia; and United States of America v. District of Columbia Water and Sewer Authority and the District of Columbia

FOR THE UNITED STATES ENVIRONMENTAL PROTECTION AGENCY:

Dated

SUSAN SHINKMAN Director Office of Civil Enforcement Office of Enforcement and Compliance Assurance

Dated

MARK POLLINS

Director, Water Enforcement Division Office of Civil Enforcement Office of Enforcement and Compliance Assurance

SUSHILA NANDA Senior Attorney Advisor Office of Civil Enforcement Office of Enforcement and Compliance Assurance U.S. Environmental Protection Agency 1200 Pennsylvania Avenue, N.W. Washington, D.C. 20460

THE UNDERSIGNED PARTIES enter into this First Amendment to Consent Decree in the matter of Anacostia Watershed Society, et al., v. District of Columbia Water and Sewer Authority and the District of Columbia; and United States of America v. District of Columbia Water and Sewer Authority and the District of Columbia

FOR THE DISTRICT OF COLUMBIA WATER AND SEWER AUTHORITY:

12/18/14 Dated

GEORGE S. HAWKINS General Manager District of Columbia Water and Sewer Authority

12/18/14 Date

18.2014

Other Gene

District of Columbia Water and Sewer Authority 5000 Overlook Avenue, S.W. Washington, D.C. 20032

VID E. EVANS DA McGuireWoods LLP One James Center 901 East Cary Street Richmond, Virginia 23219 Counsel to District of Columbia Water and Sewer Authority

THE UNDERSIGNED PARTIES enter into this First Amendment to Consent Decree in the matter of Anacostia Watershed Society, et al., v. District of Columbia Water and Sewer Authority and the District of Columbia; and United States of America v. District of Columbia Water and Sewer Authority and the District of Columbia

FOR THE DISTRICT OF COLUMBIA:

3/24/15

24/15

Dated

RASHAD M. YOUNG City Administrator District of Columbia John A. Wilson Building 1350 Pennsylvania Avenue, NW Washington, DC 20004

KARL A. RACINE Attorney General for the District of Columbia

Nos By: C Ellen A. Efros

Ellen A. Efros Deputy Attorney General Public Interest Division 441 4th Street, NW, Suite 6 South Washington, DC 20001

Dated

1

5

· · · ·

APPENDIX B

3

·

.

APPENDIX B

Table 1, attached, presents WASA's financial projections for the impact on sewer rates of the 20-year LTCP implementation schedule as specified in the consent decree. Descriptions of the heading columns in Table 1 are presented below:

Column No.	Heading	Description
1	Year No.	Sequential count of number of years starting in 2004
2	Calendar year	Calendar year starting in 2004
3	Capital	Estimated capital costs for the CSO LTCP expressed in
	2001 Dollars (\$M)	constant year 2001 dollars
4	Capital	The estimated capital costs for the CSO LTCP expressed in
	Actual Dollars (\$M)	the year of expenditure dollars using 3% per year to
		escalate the 2001 value estimate.
5	OM	Estimated operating and maintenance costs for the CSO
	2001 Dollars (\$M)	LTCP expressed in constant year 2001 dollars.
6	OM	The estimated operating and maintenance costs for the
	Actual Dollars (\$M)	CSO LTCP expressed in the year of expenditure dollars
		using 3% per year to escalate the 2001 value estimate.
7	Total	The addition of CSO Costs/OM/2001 Dollars (\$M) and
	2001 Dollars (\$M)	CSO Costs/Capital/2001 Dollars (\$M).
8	Total	The addition of CSO Costs/OM/Actual Dollars (\$M) and
	Actual Dollars (\$M)	CSO Costs/Capital/Actual Dollars (\$M).
9		The amount of actual capital costs that are debt financed.
	Capital Costs Financed (\$M)	
10	Capital Costs PAYGO (\$M)	The amount of actual capital costs that are paid from
· · · · · · · · · · · · · · · · · · ·		current year revenues on a pay-as-you-go-basis.
11	Debt Service (\$M)	Estimated annual debt service on capital costs that are
		financed using 30 year term and borrowing costs of 7%.
12	O&M (SM)	Same as Column 6, OM Actual Dollars (\$M)
13	Total Rate Requirements	The addition of PAYGO, Debt Service, O&M costs.
14	Other WASA Wastewater	Operating and capital costs for wastewater services that are
•	Costs Paid by DC	funded by retail ratepayers before the addition of CSO
	Ratepayers	LTCP costs.
15	Typical Residential Bill	Estimated annual residential wastewater bill before
	Without CSO LTCP	addition of the CSO LTCP costs.
16	Bill Increase Without CSO	Estimated annual change in residential wastewater bill
10	LTCP	before addition of CSO LTCP costs.
17	Typical Residential Bill	Estimated annual residential wastewater bill after addition
18	Without CSO LTCP	of the CSO LTCP costs.
18	Bill Increase Without CSO LTCP	Estimated annual change in residential wastewater bill
19	MHI	after addition of CSO LTCP costs.
19	TATLET	Estimated median household income (MHI) using 3% annual growth rate
20	% of MHI	
20	Lower 20%	Estimated residential bill as a percent of MHI.
21 L	LOWEL 2070	Household income of the most affluent household of the lower 20 th percentile of households in the District.
22	% of Lower 20%	Fetimated residential hill as a mean of the list of the
	70 OI LOWCI 2070	Estimated residential bill as a percent of the household income for the most affluent household of the lower 20 th
		percentile of households in the District.
		percentate of nouscholds in the District.

C: Documents and Settings/VFLICKIN/Local Settings/Temporary Internet Files/OLK2W695434-vi-wass_hop_decree_FINAL_sppx_B_in_full.DOC

The financial projections are based on certain assumptions, which include, but are not limited to the following:

- 1. Billed water use is projected to decrease at 1% per year. Residential bill estimates are based on average consumption of 100 ccf per year.
- 2. Customers are assessed a charge for water and wastewater services based on water consumption. With the exception of certain federal government customers located outside of the District, all customers pay the same rate, regardless of account class, meter size, or size of service connection. The analysis assumes this practice will continue.
- 3. The analysis assumes a revenue collection rate of 97.7% of billed amounts.
- 4. Median Household Income in the District of Columbia is projected to increase at 3% per year. The most affluent of the lower 20th percentile of households in the District have a household income in 2004 dollars of \$19,669 and this is projected to increase at the rate of inflation, which is assumed to be 3% per year.
- 5. Projections take into account discounts to low-income customers under the Authority's customer assistance program. The Authority's program covers 6,000 low-income customers and provides discounts of approximately \$500,000 each year. Each eligible participant receives an exemption for water service charges in the amount of 4 ccf per month.
- 6. The financial analysis assumes an all-in borrowing cost assumption of 7 percent including cost of issuance (including bond insurance premiums, premiums for debt service reserve facility and fees and expenses related to bond issuance; approximately 2% on the Authority's 2003 revenue bond issue). The analysis assumes a debt coverage ratio of 1.40 x Term of Debt. The financial analysis utilizes fixed rate financing with a term of 30 years.
- 7. CSO operating and maintenance and capital costs are escalated at a rate of 3% per year from 2001 cost estimates to the year of expenditure. Non CSO-related wastewater operating and capital costs are projected to increase at approximately 5 percent per year reflecting impacts of inflation and reinvestment in capital facilities.

Cocuments and Satings/NFLICKIN/Local Satings/Temporary Internet Files/OLIC2/695434-v1-wasa_kcp_decree_FINAL_appx_B_is_full.DOC

Tabla (P Financial Projections
	20-Year LTC

8

_		_																			_		_	_	_		_		-					1.1					
			X of	ž,		1.05	5	Ň	1.8%	19	2.0%	2.1%	2.1%	2.2%	2.3%	2.6%	20%	275	2.8%	ŝ	11.0	N.S.	3.5%	27.6	3.3%	3.1%	3.4%	3.4%	3.4%	10.0	160	355			ŝ	50	3 X	3.76	
				Dwor 20%		20.807	21,403	22.138	22.802	23,406	24,190	1.816	25,004	28.434	122	28,043	28.866	127.02	30.644	8	32.510	53,485	34 400	36,525	30,500 (37,686	918.96	30,083	1, 183 / 14	C.418	100.13	65.DOI	18.361	47 742	40 174	88	52,160	162'130	
21				-	1	r –	.	-	\$	-	-	••	5	-	1Z \$	\$	8	-		•	8		-			-	\$	\$				-	34		8	-	-	5 63	8.
8	1		ة *		07%	1			_		4	1.0%		1.1%	1.1	1.2%	12%	13%	Ľ	Ē	1.6%		L	Š	1.0%	1.6%					17%	L	17	Ĕ	18	ž	1.8%	1.8%	1
þ	Fifert on Liners			되	1019	43,069	44,382	45,713	47,005	107.04		61461	20.00	54,684	66.221	800 29	69.99	0C+ 10	60,278	81.18	67,131	80.145	71.220	10,000	76,667	108'11	80,168	82,665	85,040	67,501	00.210	228.00	612,20	96,685	01.642	04.666	027.70	10.958	
-	· đ			- R	2		7% \$	8% \$	<u>3 X8</u>	3	- 26	- 5	-	-	\$ %8	-	-	-	-		* 76	- 1 - 1 - 1 - 1 - 1 - 1 - 1 - 1 - 1 - 1		8 %e	3 1%8	4% \$	4X 8	13.	\$ 1%1	\$ 167	+ X	* * *	¥X		416	1.1	1 1 2	4% \$ 1	iii H
8					+							_	-		1			~					L			1	-			· 1			-						1000
F			Typical Residential Hill with CSO	5 L		8	3	37	Ŷ	9	2	3	\$	89	63	8	×	g	8	8	1.021	1,124	1.219	1,318	1,218	126	1311	1,36	1.413	1.467	3	1585.1	ð	1.710	1171	1.84	1.921	98.1	
		1		ŀ		4	- 14	\$ %	5 X	5 %	•• ≚	*	\$ X	5% \$	5 76	\$ 1%5	3		5 76	5 % 5	ž	5 X S	5 15	518	5 135	5 % 5	5 X	\$ 1%s	\$ 36	\$ 195	\$ 150	3 1%	\$ \$5	X	5% \$	5 1 2	\$ 15	5 %	
91			<u> </u>																		L	L	L											_					
<u>9</u>	Water		Tyntcal Residentia Bill with	SOLICE	15	ŝ	2	98	8	124	ž	Ś	à	284	505	8	¥8	9 6 6	811	ž	120	Ş	738	111	812	8	98	836	983	1.020	1,000	1.188	1,188	1.246	1,307	1371	1,436	1,500	1
Ļ	Other WASA Washington Confe				S 23 22 1	132.001 \$	130.87 \$	149.23	1 00°00 \$	100.47 S	1021	10.02	177.46 \$	8 37 8	81.51 \$	\$ 90.00	200.091	214.73	223.00 \$	231.78	240,78	260.14 5	260.06	\$ (88°892	200.50 \$	201.42 \$	302.77 \$	314.56 \$	326.61 1 \$	330.53 \$	\$ 91.25	366.50 \$	<u>300.76 5</u>	305.62 \$	411.D4 \$	27.06 \$	143,770 \$	461.00 \$	
	Office		AN OF	1	-		-	••	•••		-	-	-		\$	\$	\$	••			J.,	••	-		**	**	**	••	-	-		*	••	-	~	\$	-	-	ľ.
3			Total Anitum Rate Requirements		980	180	1,00	2.87	4	2	5 2 2	24.86	34.24	42.89	51.82	61.77	72.25	63.82	96,26	107.46 \$	129.05	153.94	174,50	196.36	144,60	145.21	145.84	8	147.16	147.84	148,55	149.28	150.03	150.81	151.29	151.96	162,18	152.62	NE ENE'S
			Total	۳		-	\$		-	~	_	~	-	••	*	\$	\$	\$	5			5		*		•					\$			*	\$	\$	**		5
2				5	. ă	8	022	0.37	0.56	20	ŝ	2	39	3.7B	4.06	564	8.71	19.1	9,15	10.61	12,69 (16.11	17.38	19.78	76.02	20.00	21.61	22.25	22.03	23.61	21.32	25.05	26.00	26.50	12,37	28.20	20.04	29.92	69.93
1	ncina			¥ 80			-		-		-	_	-	••	••		\$	\$	\$		5	*	\$	\$			•		\$		\$	5		\$	\$	**	•	-	*
11	CBO LTCP Financing		Debt Service	Ŵ	. 63	990	1.08	1.63	2.71	38	8.65	16.83	22.80	27.52	30.37	39.72	46.36	53.73	60.00	66.39	62.77	8 22 98	111.07	121.23	124.23 \$	124.23	124.23	121.23	13M.23	124.23	124.23	124.23	124.23	124.23	123.92	123.77	123.15	222	540.00
	CBOLT		D. C.	-		5	7 5	*	5	-	-	-	-	-	*	\$ 2	1 \$	11	\$ 6	\$	1.S	\$ 0	\$ 5	\$ 5	*	5	-	*	5	-	\$	\$	-	*	•	\$	-	-	\$ 2
10			PAYOR Countral	€	0.15	879	0.67	0.97	123	-	38	55	5	11.86	13.79	16.42	19.17	22	25,19	20.36	34.21	40.60	45.95	51,25	•	٠	1	·	·	'	•	•	•	•	·	•	•	ĺ	111.22
	•					1.86	\$ 03.	5.26 \$	14.74 \$	14.01 5	71.13	20.77	\$ 92.77	\$ 97.73	\$ 99	\$ 3 0	512129	\$ 1910	\$ 9871	95.02 \$	196 \$	191.94 \$	\$ 53.00)	\$ 103	•	**	~	*	*	••	•			•	•	••	••	-	1,641.56 \$
6			Capital Cost					·	7	7		ž	F	10	1	7	2	8	8	8	17	191	(ţ,															1,641
		П		ť	19	5.26 \$	16.28 \$	10.02 \$	19.85 \$	124 \$	76.22	86.401 \$	8 28 6	82.43	* 88	3,86 \$	3.40 \$	121.98 \$	123.19 5	33,86 \$	222.75 \$	247,06	223.85	3.17.1 \$	20.37	20.08	5	22.26	22.89 \$	3.01 \$	24.32 \$	20.05	25.00.1\$	26.58 \$	37 5	28.20 \$	28.04 5	29.91 \$	1 961
8		Ļ	Actual Dollare	E.			\$		-	~	5	20 20			9	\$	\$ 10		-				\$ 22	\$2			~				2	8	27	2	_				
		Total	, i		Ē	4.84	12,80	13.70	15.00	13 23	16790	51.81	11	522	60.22	8	62.73	73.95	72.52	76.53	28.54	133.37	17.10	18.44	10.32	10.32	20	10.20	10.8	10.22	10.22	10.32	10.32	10.32	10.22	10.22	10.22	10.22	56.00 1
		Ц				-	\$		-	-		-	-	-	•		*	••	\$	-	\$		*	-		•	-		-	•••	••			-	-		-	-	2 1,2
9	-		(Dollars		0.0	0.09	22	0.57	8	210	2	2,18	505	3.78	8	5.64	6.71	7.91	8,15	10.61	12.68	16.11	17,36	10.78	20,37	2008	21.61	222	22.68	2261	24.32	25.05	25,80	26.58	16.12	28.20	28	29.91	101.54
	C80 Coets	8	Acta	-		\$ \$	•	-	-	-		-	-	-	-	*	\$	*	\$	\$	5	•	*	-	-		-		-	-	~	*	**	~	-	-	-		-
-0	8		1 Dollar	(WS	ŝ	0.06	0.19	03	0.45	5				206	5	37	430	4.93	22	6.14	7.2	8,36	29	10.3	10.3	10.8	10.5	10.3	50	201	10.25	10.32	10.3	10.2	202	201	0.45	201	Z16.71
		Ц	<u> </u>	┢		\$ 1	5 9	-		*				5	-		••	*	~~ X	-	\$	•	*	-	-	-	4	+	-	-	-	-	*	-	-	-	-	+	-
4			ital Dóf	ŝ	4.69	5	15.0	শ্ব	19.2	16.22	ė	3	8	182	88	8	20	114.07	114.06	123.3	210.0	232.M	206.4	213.3	'	'	•	.'	ʻ	ʻ	•	'	'	·		ʻ	1		
		Cite	ter Ast	-	4.07 \$	1.40 \$	12.01 .5	5	5	12.07 \$	3			100	21.05	81.13 \$	\$ (9)	80.02	\$ 8	3 20	- 5	125.00	2	* 27	-	-	-	-	1	1	-	•• ,	•	-	-	-	+		1,138.24 5
			2004 Dollins Actual Dolline 2004 Dolline Actual Dolline		-	*	3 2	÷	-	2	5	5		2	5	5		8	5 5	F	\$ 116	- 22	₽ *	2 	**					-	-		_		_	_			1.138
~					2005	2008	1000	80	8			Ba			2018	200	102	88	2040	92020	22	R	222	222	8	88	1212		8	88	Ā	232	Sa	ž	ŝ	2	202		8
-				2-	2	Н	4	+		╉	╉	>	+	╉	4	<u>5</u>	-	+	~	-	-	-	1	-	2	-+	4	-	-	-	-	÷	-		-	-	3	+	┨
-1	÷				-	Ч	-	_	-	<u></u>	ـك		-	-	-	-	1		1	-4		<u> </u>	_	_	-		- L	-	-		-1	_	-			_	1		لـ

Case 1:00-cv-00183-TFH_Document 124-2 . Filed 01/15/16_Page 4 of 4

٩.,

. .

APPENDIX C

.

.

APPENDIX C

Certain Financial Information to Perform Financial Analysis Pursuant to Section VII

In the event that WASA seeks a modification of the Schedule pursuant to Section VII of the Consent Decree due to cost overruns or changed financial circumstances, WASA shall update its financial information. Information that may be relevant includes the following list or categories of information, and WASA agrees to provide such information in the event the United States requests it. Nothing in this Appendix in any way limits or narrows the United States' right to obtain or request other information in order to review and respond to WASA's request for a modification.

- 1. DC population, current and projected
- 2. Number of households, current and projected
 - Single-family residence
 - Multi-family buildings
- 3. Median household income
- 4. Wastewater billings and volume billed for past three years, broken out for all user classes
- 5. Wastewater revenues and expenditures for past three years.
- 6. WASA financial statements for past three years.
- 7. Prospectuses issued within the past three years.
- Rate studies prepared within the past three years related to wastewater or stormwater programs.
- 9. Per household wastewater metering fee and ROW fee
- 10. Average per household volume billed for
 - Single-family residence
 - Multi-family residence
- 11. Current baseline revenues and expenditures.
- 12. LTCP costs
 - Capital costs incurred to date
 - Capital costs projected by year
 - Additional operations and maintenance costs projected by year
 - Costs to date financed with grants (amount and interest rate by year)
 - Costs to date financed with low interest, non-market loans (amount and interest rate by

year)

a.

13. Projected costs other than those required by this consent decree that should be considered in addition to baseline costs. Identify and project by year.

- Costs necessary to comply with regulations or other legal requirements.

- Projected sewer system assessment and rehabilitation costs

- Other increases that would cause total annual expenditures to rise at a rate greater than inflation

14. Debt coverage ratio

15. Bond interest rate and term

16. Rate of inflation

17. PAYGO assumption

18. Current wastewater rate per ccf for single-family residential customers.

19. History of rate adjustments or rate recovery approach during the past five years. Identify the current basis for recovery of LTCP costs and any expected changes in the basis for the recovery of these costs. If rates are recovered through other than the wastewater rate, identify the mechanism, and the amount of costs born by each user class.

20. Projection over twenty years estimating per household impact of LTCP.

21. Current programs to provide relief to low-income residents.

22. Other documentation or analysis that EPA and/or WASA deems relevant for the particular circumstances.

APPENDIX D

Case 1:00-cv-00183-TFH Document 124-4 Filed 01/15/16 Page 2 of 34 DISTRICT OF COLUMBIA WATER AND SEWER AUTHORITY

LONG TERM CSO CONTROL PLAN

ANACOSTIA RIVER PROJECTS







DOCUMENT II-3:5-FI FACILITY PLAN



SUMMARY REPORT AND DETAILED IMPLEMENTATION SCHEDULE

SEPTEMBER 23, 2008

CDM/HMM, A JOINT VENTURE - FACILITY PLAN, DCFA #399-WSA GREELEY AND HANSEN LLC - OPERATIONAL PLAN, EPMC-III Case 1:00-cv-00183-TFH Document 124-4 Filed 01/15/16 Page 3 of 34



II-3:5-FI Anacostia River Projects Facility Plan Summary Report

TABLE OF CONTENTS

Section	Summary Report and Detailed Implementation Schedule	
1.	Background and Introduction	1
2.	Project Scope & Description of Facilities	5
3.	Project Setting	8
4.	Investigation and Evaluation of Alternatives	11
5.	Recommended Implementation Schedule for Anacostia River Projects	13
6.	Program Implementation	18
	Operational Plan and Hydraulic Design	18
	Risk Management and Construction Planning	20
	Geotechnical Investigation	20
	Project Permitting	24
	Land Acquisition and Approvals	24
	Public Notification	29
	Other ARP Implementation Factors	30

List of Figures

Figure Number

1.	Locations of Combined Sewer Overflows along the Anacostia River.	3
2.	Location of Tunnels System Relative to CSOs and Flooding Areas	4
3.	Principal Anacostia River Projects Facilities	6
4.	Principal Planned Development and Infrastructure Projects in ARP Area	10
5.	Alternative Tunnel Alignment Corridors	12
6.	Locations of Contract Divisions	15
7.	Anacostia River Projects Detailed Facility Plan Contract Divisions Implementation Schedule	17
8.	Program Implementation and Risk Management	20
9.	Locations of Borings and Geophysical Surveys	22
10.	Summary Geologic Profiles	23
11.	CSO Warning Lights on Anacostia River	29



Case 1:00-cv-00183-TFH Document 124-4 Filed 01/15/16 Page 4 of 34



II-3:5-FI Anacostia River Projects Facility Plan Summary Report

List of Tables

Table Number

1.	Anacostia River Projects, Consent Decree Milestone Dates	2
2.	Construction Contract Divisions for Anacostia River Projects	14
3.	Anacostia River Projects, Comparison of Facility Plan and Consent Decree Projects	16
4.	Project Permitting and Submittal Deadline Requirements, Based on Information Available During Facility Planning	25
5.	Summary of Property Owners along the Proposed Tunnels System Alignments	28





II-3:5-FI Anacostia River Projects Facility Plan Summary Report

Summary Report and Detailed Implementation Schedule

This report is a summary of findings and recommendations based on the Facility Plan developed for the District of Columbia Water and Sewer Authority's (Authority or WASA) Anacostia River Projects which are part of WASA's Long Term Control Plan for Combined Sewer Overflows. It has been prepared to satisfy the requirement for the Authority to submit to the United States Environmental Protection Agency (EPA), no later than September 23, 2008, a summary report and detailed implementation schedule for the Anacostia River Projects as described at Section VI, paragraph A.9. of the Consent Decree entered into by the Authority, the United States and the District of Columbia, effective March 23, 2005. Detailed information regarding the Facility Plan for the Anacostia River Projects, is provided in Document II-3:4 FD, <u>Facility Plan</u>, which includes a main document volume and four Appendix volumes of supporting and reference information.

When completed, the Anacostia River Projects are expected to reduce the average year volume of combined sewer overflows to the Anacostia River by 98 percent, and number of overflows from 82 to 2 in the average year.

1. Background and Introduction

Communities with combined sewer systems are required to prepare long term plans for control of combined sewer overflows (CSOs) in accordance with the CSO Policy at Section 402 (q) of the Clean Water Act. The Authority, after extensive stakeholder and public participation, completed its Long Term Control Plan (LTCP) for the District's combined sewer system in July 2002. The LTCP provides for control of CSOs to the Anacostia River, Rock Creek and Potomac River and was submitted for approval to the District Department of Health (DOH) and EPA.

The LTCP was approved by DOH on August 28, 2003, and on December 16, 2004 EPA reissued the Authority's National Pollutant Discharge Elimination System (NPDES) permit to include the CSO control provisions of the DOH approved LTCP. Subsequently, the Authority, the District of Columbia and the United States entered into a Consent Decree to implement the LTCP. The Consent Decree includes the schedule for the facilities included in the LTCP and was entered by the Federal Court on March 23, 2005.

Projects to control CSOs to the Anacostia River are at the top of the court ordered schedule, and the Authority is required to prepare a Facility Plan for these projects. The Facility Plan for the Anacostia River CSOs comprises engineering studies to advance the LTCP conceptual plan to a level sufficient to proceed into detailed design and construction.

The Consent Decree schedule for the Anacostia River Projects, including milestone dates, is summarized in Table 1.





II-3:5-FI Anacostia River Projects Facility Plan Summary Report

Table 1Anacostia River ProjectsConsent Decree Milestone Dates
(not later than dates)

Project	Award Contract for Design	Award Contract for Construction	Place in Operation
Anacostia River Projects Facility Plan	Sep 23, 2005	n/a	Sep 23, 2008 ⁽¹⁾
Storage/Conveyance Tunnel From Poplar Point to Northeast Boundary	Mar 23, 2009	Mar 23, 2012	Mar 23, 2018
Anacostia Outfall Consolidation	Mar 23, 2013	Mar 23, 2016	Mar 23, 2018
Storage/Conveyance Tunnel Parallel to Northeast Boundary Sewer	Mar 23, 2015	Mar 23, 2018	Mar 23, 2025
Northeast Boundary Side Tunnels	Mar 23, 2019	Mar 23, 2022	Mar 23, 2025
Poplar Point Pumping Station	Mar 23, 2012	Mar 23, 2015	Mar 23, 2018
Separate Fort Stanton Drainage Area (Outfall 006)	Mar 23, 2006	Mar 23, 2008	Mar 23, 2010
Fort Stanton Interceptor	Mar 23, 2013	Mar 23, 2016	Mar 23, 2018

(1) Requires WASA to submit a summary report and detailed implementation schedule to EPA.

There are fourteen existing CSO outfalls along the Anacostia River as shown on Figure 1. Under the LTCP, the area tributary to Outfall 006 is being separated. That project is under construction and scheduled to be placed in operation by March 23, 2010. The remainder of the CSOs, shown on Figure 1, are included in the facilities that comprise the Facility Plan for the Anacostia River Projects (ARP) program. The ARP program comprises a tunnels system together with diversion and overflow facilities to capture, store and convey combined sewer flow. In addition to providing CSO control, the tunnels system is designed to control chronic surface flooding on the combined sewer system in the Northeast Boundary Area. The chronic surface flooding is the result of a lack of adequate capacity in the existing Northeast Boundary Trunk Sewer. The tunnels system, CSO locations and the Northeast Boundary areas prone to surface flooding are shown on Figure 2.



Case 1:00-cv-00183-TFH Document 124-4 Filed 01/15/16 Page 7 of 34



II-3:5-FI Anacostia River Projects Facility Plan Summary Report

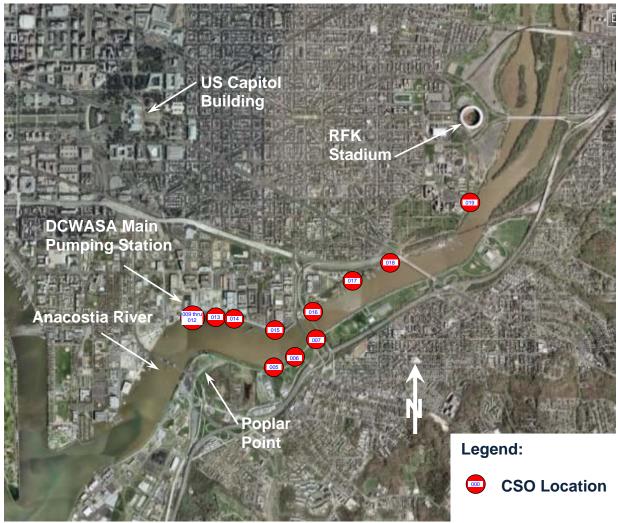


Figure 1: Locations of Combined Sewer Overflows along the Anacostia River

As shown on Figure 2, the tunnels system extends from the Authority's Blue Plains Advanced Wastewater Treatment Plant (Blue Plains or BPAWWTP), along the Potomac and Anacostia Rivers and into the Northeast Boundary Area. Existing CSOs will be conveyed into the tunnels system through a system of diversion sewers and drop shafts. Similar diversion facilities will be used to provide relief for the existing Northeast Boundary Trunk Sewer. Flow captured in the tunnels will be treated at Blue Plains. Flows in excess of the tunnels storage capacity and Blue Plains treatment capacity will overflow to the Potomac and Anacostia Rivers at locations shown on Figure 2.



Case 1:00-cv-00183-TFH Document 124-4 Filed 01/15/16 Page 8 of 34





Figure 2: Location of Tunnels System Relative to CSOs and Flooding Areas



Case 1:00-cv-00183-TFH Document 124-4 Filed 01/15/16 Page 9 of 34



II-3:5-FI Anacostia River Projects Facility Plan Summary Report

The tunnels system shown on Figure 2, is a result of the following:

- The LTCP approved by DOH on August 28, 2003, which provided for the tunnel's system to terminate at its south end on Poplar Point and;
- Supplement No.1 to the LTCP, which comprises the Blue Plains Total Nitrogen Removal/Wet Weather Plan submitted to EPA on October 12, 2007. This plan provides for modifying the LTCP Consent Decree to blend the new nitrogen limit for Blue Plains and wet weather treatment. The principal provisions of the plan include the addition of enhanced nitrogen removal (ENR) at Blue Plains and extension of the tunnels system from Poplar Point to Blue Plains, including tunnel dewatering and enhanced clarification facilities at the tunnels system terminus.

2. Project Scope & Description of Facilities

Principal facilities included in the Anacostia River Projects are shown on Figure 3 and include approximately 12.9 miles of tunnels, 17 shafts for conveyance of flows into the tunnels system, overflow structures, air venting and management, and maintenance and inspection access. In addition to the underground works, diversion chambers and sewers will be constructed to capture and divert flows from the existing combined sewer system into drop shafts that will convey the flows to the tunnels system. The tunnels will be constructed using pressurized-face soft ground tunnel boring machines (TBMs). The tunnels and shafts will be constructed at depths to invert between 70 and 200 below existing ground elevation.

The principal elements that comprise the ARP are described briefly as follows:

- Blue Plains Tunnel (BPT) –The BPT follows an alignment that starts at Blue Plains, traverses west of Interstate 295 along the Potomac River through Bolling Air Force Base (BAFB) and the Anacostia Naval Annex, then crosses under the Anacostia River north of the existing WASA Main Outfall Sewers (which extend from WASA's Main Pumping Station to Poplar Point), and terminates in the north yard area of WASA's Main Pumping Station. The BPT will have an inside diameter of 23 feet and a permanent lining of precast concrete segments connected by bolts and gaskets. This lining system will be used for all tunnel reaches on the ARP for bored tunnels. Shafts located along the BPT include a dewatering pumping station shaft at Blue Plains; a tunnel overflow shaft within BAFB downstream of a new connection to the Potomac Outfall Sewers; a combination drop and junction shaft with the Anacostia River Tunnel near Poplar Point; and a drop shaft at WASA's Main Pumping Station.
- Anacostia River Tunnel (ART) The ART begins at the junction shaft with the BPT at a location approximately 750 feet south of the existing Poplar Point Pumping Station. It then traverses under the Washington Metropolitan Area Transit Authority (WMATA) Green Line at Poplar Point, follows Anacostia Park to a point east of the 11th Street Bridges where it crosses the Anacostia River, and then follows the north (west) shore of the river from Water Street to an interface with the Northeast Boundary Tunnel immediately north of the planned CSO 019 facilities. The ART is planned to be constructed from the CSO 019 area southward to the junction shaft with the BPT, with all





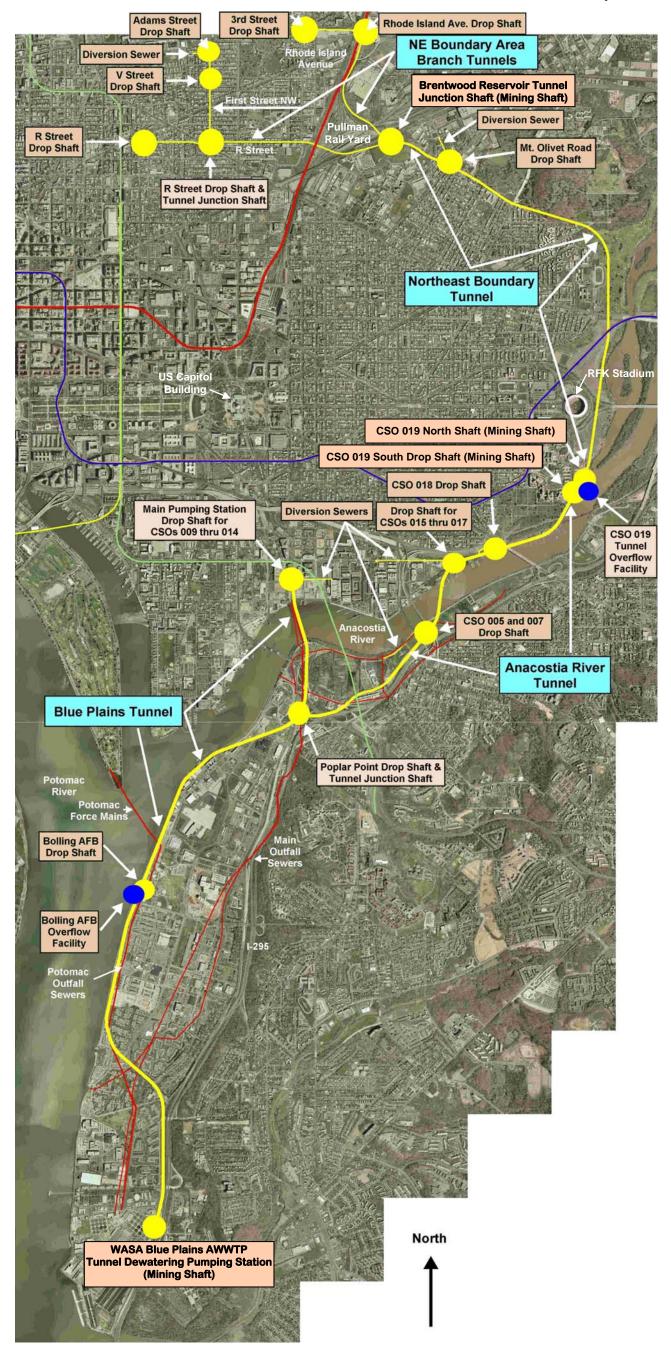


Figure 3: Principal Anacostia River Projects Facilities





tunnel construction staging from the south parking lot area of RFK Stadium. Flows from CSOs 005 and 007 on the south side of the river will be captured in a new diversion sewer and conveyed into the tunnel at a drop shaft located between the approach roadways for the 11th Street Bridges. Flows from CSOs 015, 016 and 017 on the north (west) side of the river also will be captured in a new diversion sewer and conveyed to a drop shaft located at the intersection of Water Street SE and M Street SE. Flows from CSO 018 on the north (west) side of the river will be conveyed to a drop shaft somewhat to the east along M Street near Barney Circle. At the CSO 019 area, a drop shaft will accept flows from the existing Northeast Boundary Trunk Sewer above CSO 019. In addition, the drop shaft will serve as a tunnel overflow shaft, and a second tunnel overflow shaft will also be constructed. The CSO 019 area is the limit of the first phase of facilities construction and facilities system operation. The Consent Decree requires the new ARP facilities from Blue Plains to the CSO 019 area to be placed in operation by March 23, 2018.

- Northeast Boundary Tunnel (NEBT) The NEBT will be excavated north from the CSO 019 area under the RFK Stadium parking lots along the Anacostia River, Langston Golf Course and under the National Arboretum. It will then continue west along Mount Olivet Road NE and terminate at WASA's Brentwood Reservoir site adjacent to New York Avenue. Since the ART will be operating while the NEBT is under construction, a temporary isolation plug or physical separation (bulkhead) between the ART and NEBT tunnels must be in place to provide for the safety of the workers constructing the NEBT. This separating plug or bulkhead will be constructed by the ART construction contractor. Along the NEBT there will be a drop shaft near the intersection of Mount Olivet Road NE and West Virginia Avenue NE to receive flows from this flooding area. The tunnel terminus at the Brentwood Reservoir will be at a shaft for extraction of the TBM. This shaft will also serve as a junction shaft for connecting the Northeast Boundary Area branch tunnels.
- Northeast Boundary Area Branch Tunnels Three branch tunnels will convey flows from flooding areas west of the Pullman Rail Yard: the R Street Branch Tunnel (RSBT), the Rhode Island Avenue Branch Tunnel (RIBT), and the First Street NW Branch Tunnel (FSNWBT). These tunnels have been planned with inside diameters of 12 feet. Drop shafts are planned at the upstream ends of the respective tunnels. The RSBT and FSNWBT will join at an intermediate, combination drop and junction shaft. As for other drop shafts, these will connect to the existing combined sewer system via diversion chambers and sewers.

Diversion Chambers and Sewers – In order to capture and convey flows from the existing combined sewer system to the respective drop shaft facilities, diversion chambers will be constructed at the points of diversion, and diversion sewers will be constructed from those points to the nearest drop shafts. These will involve surface construction at the diversion points and potentially at intermediate locations along the diversion sewer alignments, depending on the construction technology applied. Microtunneling and pipe-jacking applications are being considered for construction of diversion sewers, depending





on the feasibility of the respective technologies with respect to the site conditions. The most significant diversion sewer alignments include:

- Tingey Street SE, connecting to drop shaft facilities at the Main Pumping Station
- M Street SE and Water Street SE areas, connecting to drop shaft facilities along Water Street SE and M Street SE
- Mount Olivet Road neighborhood area diversions
- Northeast Boundary Area diversions connecting to the branch tunnels described above

3. Project Setting

Facilities to be constructed and operated will be located in a variety of settings ranging from open space and public lands to well developed residential and commercial neighborhoods. Several areas are also being planned to undergo substantial development and infrastructure improvements prior to and during construction of the ARP facilities. Therefore, the siting of facilities and planning for construction and facilities operations has involved a substantial degree of coordination and collaboration with numerous government agencies, citizen groups and neighborhoods, military commands, railroad entities, utility companies and other interested parties. Planning has been designed to minimize disturbance to neighborhoods as well as physical and construction staging interfaces with planned property development and major infrastructure projects.

The storage and conveyance tunnels are predominantly located in soil strata, and therefore soft ground tunneling technologies will be employed. Tunnel construction will be performed by Tunnel Boring Machines (TBMs) that will be driven from mining shafts at locations shown on Figure 3. The majority of tunnel construction activities will be concentrated at the mining shaft locations. Consequently, the mining shaft areas require substantial staging areas for material handling, construction logistics, and utility support. The recommended plan is based on the use of two sites for the majority of tunnel construction: WASA's Blue Plains site for construction of the BPT to Main Pumping Station and the southern parking lot area of RFK Stadium for construction of the ART to its junction with the BPT; and the NEBT to its terminal shaft at Brentwood Reservoir in the vicinity of New York Avenue NE. The Brentwood Reservoir site will also be a construction work site for mining and construction of approximately 2.6 miles of the branch tunnels.

Improvements in tunneling technology during the past couple of decades will result in fewer impacts on the surrounding neighborhoods and environment than in the past and provides the ability to construct tunnels within more variable and difficult ground conditions than in the past. However, the minimization of risks associated with the ARP tunnels program is a key consideration as for any other underground construction program. Such risks could involve, but are not limited to:

- Ability to perform the work under varying or adverse geological conditions
- Protection of structures and utilities from settlement or other adverse impacts
- Encountering unknown subsurface obstructions that impede tunnel advance





 Major mechanical failures of the TBM that may require construction of an unplanned access from the surface or extensive ground improvement to rescue and repair the TBM

These risks are particularly important considerations for the design and construction of soft ground tunnels compared to tunnels constructed in intact rock, as has been the case for many CSO tunnels that have been constructed prior to the introduction of modern soft-ground tunneling technology.

In consideration of the risks above, as well as in the interest of minimizing the need to acquire private property or easements, the tunnel alignments have been located to be predominantly in open land within public space and to not pass directly below existing surface structures. These public lands include D.C. streets and properties occupied by WASA, development land, park land, BAFB, the Anacostia Naval Annex, the RFK Stadium site, and the National Arboretum. Rights are required for construction and operation of the tunnels underneath private properties, including CSX and WMATA properties at five locations and several small privately owned parcels for subsurface easements along the tunnels alignments. Easements for small privately owned parcels along sections of the alignments are required because of the minimum turning radii needed for the TBMs to facilitate excavation and construction of the pre-cast concrete tunnel lining.

To avoid subsurface obstructions and to protect structures and utilities from settlementinduced damage, the Facility Plan development included a limited subsurface geotechnical exploration program to investigate geological conditions along the planned tunnel alignments and research of the major infrastructure and structures in proximity to the alignments. The alignment of the ART is greatly influenced by avoidance of past, present, and future bridge piers and piles while maintaining a minimum radius of curvature for tunnel construction. Protection and avoidance of damage to WMATA transit structures is also a consideration. The tunnel alignments cross under the subsurface Green Line just west of Anacostia Station, the aerial section of the Blue Line in the northern parking area of RFK Stadium, and the surface Red Line track south and north of the Rhode Island Avenue Station. Additionally, the Tingey Street Diversion Sewer will cross above the WMATA Green Line. Traversal of the Bolling AFB and Anacostia Naval Annex also include consideration of not only protection of existing structures and infrastructure, but also security considerations during construction and systems operations.

For the branch tunnels west and north of the NEBT terminus shaft, the local area along the tunnel alignments is predominantly residential with some commercial properties and small public parks. Tunnels in this area will be primarily to provide conveyance of storm flows rather than provide storage during a storm event. Consequently, they are planned to be smaller than the main storage / conveyance tunnels, which lessens the potential for surface or structural settlement. At the currently planned diameters, these tunnels will be constructed using the same methodology as the main storage / conveyance tunnels. If it is determined, as the design proceeds, that these can be smaller tunnels, alternative tunnel construction technologies may be applied, such as pipe jacking or micro-tunneling. The determination of the appropriate technology will likely occur during the design phase of the program based on a more extensive site characterization and geotechnical investigation program.



Case 1:00-cv-00183-TFH Document 124-4 Filed 01/15/16 Page 14 of 34



II-3:5-FI Anacostia River Projects Facility Plan Summary Report

Coordination with other planned development and infrastructure projects also had a significant influence on the siting of the facilities. The Principal projects include those shown on Figure 4 and are:

- The planned development of residential and commercial properties and public lands at Poplar Point and the planned replacement of the South Capitol Street Bridge with associated modifications to the I-295 interchange in this area.
- The planned development of Diamond Teague Park, currently under construction, located along the north bank of the Anacostia River immediately to the south and east of Nationals Stadium and to the south and west of WASA's O Street Pumping Station.



Figure 4: Principal Planned Development and Infrastructure Projects in ARP Area





- On the north (west) shore of the Anacostia River, planned property development at the Southeast Federal Center near WASA's Main Pumping Station, Maritime Plaza and Boathouse Row developments near Water Street, and the Hill East development project near CSO 019 have to be considered relative to the siting of facilities.
- Another major infrastructure project that impacts the design and construction of facilities on both sides of the Anacostia River is the replacement of the 11th Street Bridges by the District Department of Transportation (DDOT). Coordination is required for diversion chambers and sewers as well as the drop shaft facility for CSO 005 and CSO 007.
- In the Northeast Boundary Area, extensive development has been accomplished near New York and Florida Avenues, with more planned to be completed over the next 20+ years while the ARP is under design and construction. Much of this development will be accomplished under the District's NoMA project (North of Massachusetts Avenue).

4. Investigation and Evaluation of Alternatives

During development of the recommended plan, a number of alternatives and variations of alternatives for the configuration of facilities were investigated and evaluated in an organized and systematic manner. The major alternative alignment corridors which were investigated are presented on Figure 5. These alternatives were evaluated relative to their ability to achieve the required system hydraulic operational performance, as well as their respective programmatic profiles (e.g., estimated cost, schedule, risks, real estate needs, permitting, and degree of required coordination with other agencies and projects and community impacts, if any).

Overall, 12 alternative tunnel horizontal alignments, with some associated variations for localized conditions, were investigated for the tunnels between Poplar Point and the Northeast Boundary Area. For the BPT, three alternative alignments were investigated to varying degrees.

Alternative configurations were also investigated for construction and operation of deaeration facilities and drop shafts. Where such facilities have been constructed in rock as part of CSO storage and conveyance systems in major cities such as Milwaukee and Atlanta, deaeration facilities were constructed in horizontal chambers at the terminus of tunnel segments or adjacent to the tunnel with a small-diameter connecting tunnel or adit between the drop shaft and the tunnel. In those cases, the deaeration chambers were also typically of similar or larger cross-section than the tunnel. For the soil conditions anticipated for the ARP, construction of that same type of configuration could prove difficult and risky. Accordingly, an alternative configuration for locating the deaeration facility within a construction shaft in line with the tunnel has been developed for the ARP program. For this configuration, flows will enter the drop shaft through a tangential approach ramp and vortex generator, which is typical for many CSO facilities. However, at the base of the drop shaft the flow would transition to a circular channel to allow deaeration of the flow before the flow enters the tunnels system.



Case 1:00-cv-00183-TFH Document 124-4 Filed 01/15/16 Page 16 of 34



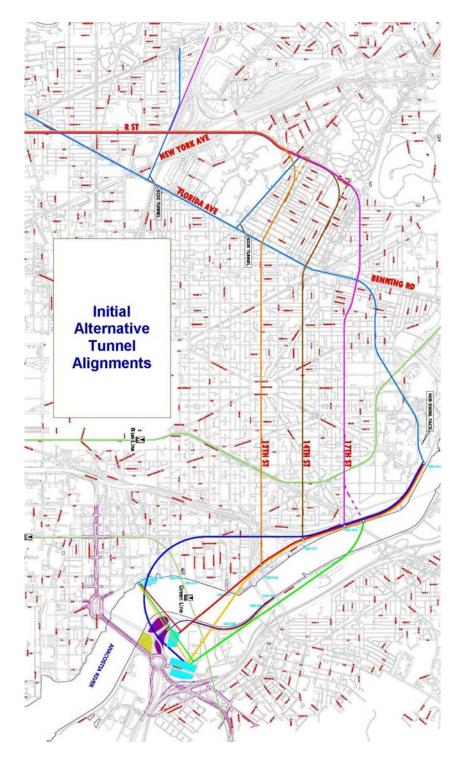


Figure 5: Alternative Tunnel Alignment Corridors





5. Recommended Implementation Schedule for Anacostia River Projects

The Facility Plan documents provide an expanded description of the facilities to be designed, constructed and placed in operation for the Anacostia River Projects, together with an associated schedule, estimated costs and other program related activities and issues.

The implementation schedule for the ARP has been developed to provide for construction through a number of individual contracts or contract divisions based on principal consideration as follows:

- Limit the value of construction contracts to the availability of bonding capacity and contractor resources in the tunneling industry.
- Separate work by degree of risk, contractor specialty and availability of local resources. Basically, this means separating the deep tunnel work from the near surface work such as diversion structures and sewers.
- Sequencing and interfacing requirements for the individual contract divisions
- Ability to meet and exceed goals for MBE/WBE participation.
- Timeframes required for the various construction activities such as time for procurement and delivery of the large tunnel boring machines and anticipated tunnel mining rates.

Construction contract divisions developed for implementation of the ARP are summarized in Table 2 and shown on Figure 6.

A comparison between the projects developed in the Facility Plan and those in the Consent Decree is summarized in Table 3. This comparison relates compliance dates for the Consent Decree projects to the Facility Plan Contract Divisions.

A detailed implementation schedule for the Facility Plan Contract Divisions is shown on Figure 7. Also shown on Figure 7 are the proposed projects and milestone dates for a modification of the Consent Decree that reflects facility planning. Additionally, the schedule shows permitting timeframes related to the proposed construction. The modified Consent Decree projects milestones match the milestones for the projects in the existing Consent Decree.

Principal features included in the detailed implementation schedule shown on Figure 7 are summarized as follows:

- An 18-month period from award of construction contract, for manufacture, delivery, assembly and start-up of a TBM. This means that actual tunnel mining starts 18 months after construction contract award.
- Tunnels shafts construction starts upon award of construction contract.
- Tunnels mining derived from the available geotechnical information and other experience has been based on an average rate of 40 feet per day.





- Contract Divisions C, E, F and G, which interface with Contract Division H, the Anacostia River Tunnel, will be completed to a "Ready to be Placed in Operation" stage before the Division H contract is awarded.
- The construction contract award date for Contract Division K, the Northeast Boundary Branch Tunnels, occurs on the "Place in Operation" date for Contract Division H, the Anacostia River Tunnel.
- The construction contract award date for Contract Division J, the Northeast Boundary Tunnel occurs at a point when there should be sufficient time for Contract Division K to vacate the Brentwood shaft site, which is the recovery shaft for Contract Division J.
- Contract Division H, Anacostia River Tunnel has the responsibility for activating connections, constructed under other contracts, to place the system between Blue Plains and CSO 019 in operation.
- Contract Division J, Northeast Boundary Tunnel has the responsibility for activating connections, constructed under other contracts, to place the system between CSO 019 and the Northeast Boundary area in operation.

CONTRACT DIVISION	DESCRIPTION
А	Blue Plains Tunnel and Main Outfall Sewers Diversion
В	Tingey Street Diversion Sewer for CSOs 013 and 014
С	CSO 019 Overflows and Diversion Structures
D	Bolling AFB Overflow and Potomac Outfall Sewer Diversion
Е	M Street Diversion Sewer for CSOs 015, 016, and 017
F	CSO 018 Diversion Sewer
G	CSO 005 and 007 Diversion Sewer
Н	Anacostia River Tunnel
Ι	Main Pumping Station Diversions
J	Northeast Boundary Tunnel
К	Northeast Boundary Branch Tunnels
L	Northeast Boundary Diversions
М	Mt. Olivet Road Diversions
Y	Blue Plains Tunnel Dewatering Pumping Station and Enhanced Clarification Facility
Z	Poplar Point Pumping Station Replacement

 Table 2

 Construction Contract Divisions for Anacostia River Projects



Case 1:00-cv-00183-TFH Document 124-4 Filed 01/15/16 Page 19 of 34



II-3:5-FI Anacostia River Projects Facility Plan Summary Report

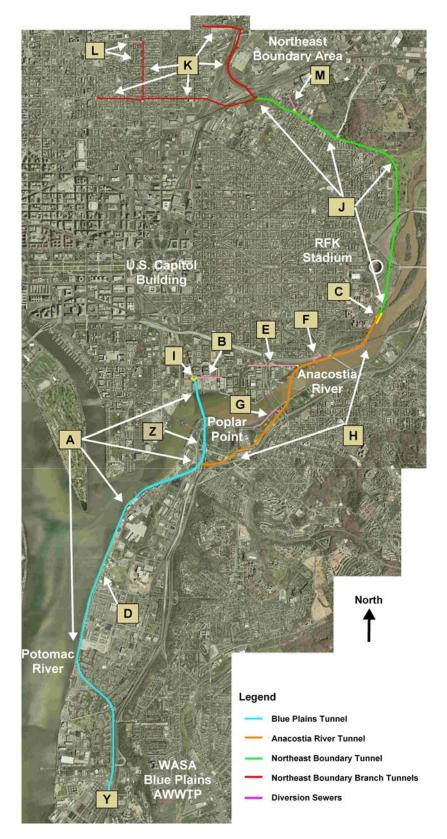


Figure 6: Locations of Contract Divisions





Table 3Anacostia River ProjectsComparison of Facility Plan and Consent Decree Projects

			-
FACILITY PLAN CONTRACT DIVISION	FACILITY PLAN PROJECT	MATCHING CONSENT DECREE PROJECT	CONSENT DECREE COMPLIAN PROJECT
A	Blue Plains Tunnel and Main Outfall Sewers Diversion	Storage/Conveyance Tunnel from Poplar Point to Northeast Boundary	Contract Division A award dates for be used to determine compliance f
E	M Street Diversion Sewer for CSOs 015, 016, and 017 CSO 018 Diversion Sewer	Anacostia Outfall Consolidation	Contract Divisions E and F award construction to be used to determin
H	Anacostia River Tunnel	Storage/Conveyance Tunnel from Poplar Point to Northeast Boundary	Contract Division H Place in Oper for Consent Decree project date
G	CSO 005 and 007 Diversion Sewer	Fort Stanton Interceptor	Contract Division G replaces funct Interceptor to be deleted.
Z	Poplar Point Pumping Station Replacement	Poplar Point Pumping Station	Contract Division Z has same com
J	Northeast Boundary Tunnel	Storage/Conveyance Tunnel Parallel to Northeast Boundary Sewer	Contract Division J Place in Opera Consent Decree projects date
K	Northeast Boundary Branch Tunnels	Storage/Conveyance Tunnel Parallel to Northeast Boundary Sewer	Contract Division K award dates for be used to determine compliance f
К	Northeast Boundary Branch Tunnels	Northeast Boundary Side Tunnels	Contract Division K award dates for and Place in Operation date to be uproject dates
Y	Blue Plains Tunnel Dewatering Pumping Station and Enhanced Clarification Facility (ECF)	Poplar Point Pumping Station and Excess Flow Improvements	Contract Division Y Place in Oper Consent Decree project date; ECF
L			



ANCE DATES RELATED TO FACILITY PLAN

s for detailed design and contract for construction to e for Consent Decree project dates

rd dates for detailed design and contract for nine compliance for Consent Decree project dates

peration Date to be used to determine compliance

nction of Consent Decree project; Fort Stanton

ompliance dates as Consent Decree project

eration date to be used to determine compliance for

s for detailed design and contract for construction to e for Consent Decree project dates

s for detailed design and contract for construction e used to determine compliance for Consent Decree

peration date to be used to determine compliance for CF replaces Excess Flow Improvements



															R YEARS								
		-	-	-		2008	2009	2010	2011	2012	2013	2014	2015	2016	2017	2018	2019	2020	2021	2022	2023	2024	2025
	FACILITY PLAN PROJECTS RELATED TO	Award Contract for	Award Contract for	Dia a in Onematica																			
	MODIFIED CONSENT DECREE PROJECTS AND ASSOCIATED MODIFIED CONSENT DECREE MILESTONES ⁽¹⁾	Detailed Design	Construction	Place in Operation																			
	Storage/Conveyance Tunnel from Blue Plains to CSO 019	March 23, 2009	May 1, 2011	March 23, 2018			★ 3/23/200	q	★5/1/20	11						★ 3/23/201	8						-
	M Street Diversion Sewer and CSO 018 Diversion Sewer	March 23, 2003	March 23, 2016	March 23, 2018			V 3/23/200	Ĩ	▼3/1/20	i i	★ 3/23/201	3		* 3/23/20	16	¥ 3/23/201						, '	1
	CSO 005 and 007 Diversion Sewer	March 23, 2013	March 23, 2016	March 23, 2018							3/23/201			3/23/20	16	3/23/201						, '	1
	Poplar Point Pumping Station Replacement	March 23, 2012	March 23, 2015	March 23, 2018						★ 3/23/20	12	1	★ 3/23/201	5		¥3/23/201						, '	3/23/2025
	Northeast Boundary Storage/Conveyance Tunnel	March 23, 2016	March 23, 2018	March 23, 2025						1			'	▼3/23/20	16	¥ 3/23/201	18					, '	l 🔹 👘
	Northeast Boundary Branch Tunnels	March 23, 2019	March 23, 2022	March 23, 2025										'		l '	★ 3/23/201	9		★ 3/23/202	22	, '	l 🐳 👘
	Blue Plains Tunnel Dewatering Pumping Station and Enhanced Clarification Facilities	April 1, 2013	July 1, 2014	March 23, 2018							▼4/1/2013		₹7/1/2	015		* 3/23/201	8			l '		'	3/23/202
	GENERAL TIME FRAMES FOR																					[]	
	PERMIT APPLICATIONS BY CONTRACT DIVISION																						
	DC Water and Sewer Authority	2 months prior to						A,C,E F,G 🔻		★ H		♥ ♥		▼ ^K	₩ M		∆ 1					,,	
	Department of Consumer & Regulatory Affairs	3 months prior to	60% design				A,C,E 💙	F,G 💙	B	• н	lu¥	♥ D			₩м		, ¶ i					,	
	Department of Health, DC Fire & Emergency Medical Services	30% design					★ A	_		₩н	-			₩К			* 1					,	
	DC Department of Environment	3 months prior to	60% design				A,C,E 🔻		₩В			V D			¥м				₹L			, '	1
	DC Department of Public Works	30% design	0				A,C ♥ ♥	E G 🛡	1	II ^H	1♥			₩К	₩м		▼ ¹		₩ L			, '	1
	DC Department of Parks & Recreation US Army Corps of Engineers	2 months prior to 30% design	Construction NTP				A 🐨 🖤		▼ A	¶ v ⊨	н₩	L. 'V	₽₩					٦Å				,	1
	Bolling AFB (DOD), Department of the Air Force	Design NTP					₩A V	C		V ⁿ		A D										, '	1
	US Navy	Design NTP Design NTP					₩A				•▼											, '	1
	CSX Corporation	Design NTP					▼ ⁿ						Ι,	Lĸ		Ι.						, '	
			AWARD CONTRACT	READY TO BE												Ì	1						
CONTRACT	DESCRIPTION	FOR DETAILED	FOR	PLACED IN	PLACE IN																	/ /	
DIVISION		DESIGN	CONSTRUCTION	OPERATION (2)	OPERATION																	/ /	
				of Elothold																			
Α	Blue Plains Tunnel and Main Outfall Sewers Diversion	March 23, 2009	May 1, 2011	July 1, 2015	(3)																	, '	
																						′	
в	Tingey Street Diversion Sewer for CSOs 013 and 014	October 1, 2010	October 1, 2012	October 1, 2014	(3)																	, '	1
•	Tingey Street Diversion Sewer for CSOS 013 and 014	October 1, 2010	October 1, 2012	October 1, 2014	(3)																	, '	1
																			LEG	END	Н		
с	CSO 019 Overflows and Diversion Structure	June 1, 2009	March 1, 2011	November 1, 2013	(3)																I	, '	1 /
																				Detailed	Design	′	
D	Bolling AFB Overflow and Potomac Outfall Sewer Diversion	October 1, 2013	July 1, 2015	July 1, 2017	(3)															Bid and	Award	, '	
, , , , , , , , , , , , , , , , , , ,	Boning Al B Overnow and Fotomac Outran Sewer Diversion	October 1, 2013	5 ary 1, 2015	5 ary 1, 2017	(3)																Awaru	, '	1 /
																				Constru	ction	,;	
E	M Street Diversion Sewer for CSOs 015, 016, and 017	August 1, 2009	May 1, 2011	November 1, 2013	(3)																	, '	1 /
																						′	
F	CSO 018 Diversion Sewer	April 1, 2010	January 2, 2012	July 1, 2013	(3)																	, '	1
'	CSO UTU Diversion Sewer	April 1, 2010	Sandary 2, 2012	July 1, 2013	(5)																	, '	1 /
																						;	
G	CSO 005 and 007 Diversion Sewer	April 1, 2010	January 2, 2012	July 1, 2013	(3)																	, '	1 /
																						'	
н	Anacostia River Tunnel	November 1, 2011	November 1, 2013	March 23, 2018	March 23, 2018																	, '	1
	Anacosta Arter Funner	November 1, 2011	November 1, 2013	<i>march</i> 23, 2010	<i>march</i> 25, 2010																	, '	1
																						·	
I	Main Pumping Station Diversions	January 2, 2013	January 2, 2015	December 31, 2017	(3)																	, '	1
																						′	$ \longrightarrow $
J	Northeast Boundary Tunnel	January 2, 2019	January 2, 2021	March 23, 2025	March 23, 2025																		L /
v	Northouse Boundary Funnor	Cunicary 2, 2010	oundury 1, 1011	<i>March</i> 20, 2020	<i>march</i> 20, 2020																		
																						,	
к	Northeast Boundary Branch Tunnels	January 2, 2016	March 23, 2018	July 1, 2022	(4)																	, '	1 /
										-												/	
L	Northeast Boundary Diversions	March 23, 2014	March 23, 2016	March 23, 2018	(4)																	, '	1 /
-	·······																					·	
				_																			
м	Mt. Olivet Road Diversions	January 2, 2017	January 2, 2019	December 31, 2020	(4)																I I	, I	1 1
								———	<u> </u>			<u> </u>				<u> </u>				<u> </u>			I
	Blue Plains Tunnel Dewatering Pumping Station and	April 1, 2013	July 1, 2015	December 31, 2017	(3)					1										I I		, I	1
	Enhanced Clarification Facility (ECF)		•	,																			
	Den fen Deint Denning Otetien Den ferennet	Manut 00,0040	March 62, 6545	Manual CO. CO. 4	March 62, 0010																		
Z	Poplar Point Pumping Station Replacement	March 23, 2012	March 23, 2015	March 23, 2018	March 23, 2018															I I		, I	1 1
											I						8						

Note: 1 2

See Table 3 for comparison of Facility Plan and Consent Decree Projects Means that facilities included in contract can be placed in operation when a subsequent contract is placed in operation. Will be placed in operation when Contract Division H is placed in operation. Will be placed in operation when Contract Division J is placed in operation.

3 4

Figure 7: Anacostia River Projects Detailed Facility Plan Contract Divisions Implementation Schedule



Case 1:00-cv-00183-TFH Document 124-4 Filed 01/15/16 Page 22 of 34



II-3:5-FI Anacostia River Projects Facility Plan Summary Report

6. Program Implementation

The Authority and its consultants have developed the Facility Plan and implementation schedule. This work has been frequently reviewed by the Authority's Project Review Board (PRB). The PRB is comprised of nine individuals with a high level of experience and expertise in planning, engineering, construction and management of projects of similar type and scope to those in the ARP program. The Project Review Board has endorsed the Facility Plan and contributed suggestions and recommendations for its implementation.

The following subsections describe findings to-date regarding issues and other factors associated with the implementation of the Anacostia River Projects together with discussion of various aspects that are pertinent to its successful and timely completion.

Operational Plan and Hydraulic Design

The following criteria were selected by WASA for the operational plan and hydraulic design of the Anacostia River Projects.

- Comply with the LTCP Consent Decree, as modified to accommodate the Total Nitrogen Removal / Wet Weather (TN/WW) Plan.
- Reduce CSO overflows on the Anacostia River to the level identified in the approved LTCP: two CSO overflows and 54 million gallons (mg) of overflow per average year.
- Provide flood relief to the Northeast Boundary (NEB) Drainage Area up to a 6-hour 15year design storm.
- Provide solids and floatables control for remaining overflows.
- Consolidate CSO's 016, 017 and 018 in the Anacostia Marina area such that all overflows are either stored in the tunnel or conveyed by the tunnel for overflow at another location.
- Configure the system to operate passively by gravity, without use of active operation gates or other such controls.
- Configure the system to prevent flooding of basements and flooding to grade. Where
 existing conditions in the collection system cause these conditions, arrange the tunnel
 system to improve hydraulic performance to the extent practicable.

The hydraulic design of the tunnels system was performed using the model prepared to develop the LTCP: the Danish Hydraulic Institute's MOUSE Model. The model was updated to reflect changes to the collection system since the development of the LTCP. The following summarizes key elements of the hydraulic design and operational plan:

<u>System operation</u>: The tunnels system is designed to fill by gravity. If storms produce volumes that exceed the capacity of the system, the tunnels system has been configured to overflow to the receiving waters by gravity. The only facility that requires active operation during storms is the tunnel dewatering pumping station. The facilities that control diversions into and overflows from the tunnel typically comprise weirs, orifices and other static hydraulic controls.





- Extent of Northeast Boundary Flooding Protection: The tunnels system is designed to provide flooding protection to the Northeast Boundary area up to a 15-year, 6-hour design storm. It has been determined that most existing trunk and local street sewers in the drainage area do not have adequate capacity to convey the design storm. This is not unexpected since the sewers were constructed prior to the adoption of the 15-year storm as the bases for design. Since most of the existing sewers in the Northeast Boundary area do not have the capacity to convey the design storm, evaluations were made to determine the extent of flooding relief that would be provided by the ARP. These evaluations showed that it was cost prohibitive to bring all sewers in the Northeast Boundary area up to the 15-year design standard. Instead, the following design criteria were adopted for the program:
 - Provide flooding relief for the Northeast Boundary Trunk Sewer from it's outlet at CSO 019 to 1st Street NW
 - Provide relief to the following chronic flood areas and to the trunk sewers serving the areas listed below that are located between the Northeast Boundary Trunk Sewer and the flood areas:
 - Area 1 Rhode Island Avenue N.E. between 4th and 6th Streets
 - Area 2 West Virginia Avenue N.E. near Mt. Olivet Road
 - Area 3 P Street and 1st Street N.W.
 - Area 5 Rhode Island Avenue N.W., near 6th and R Streets
 - Area 6 Thomas and Flagler Streets, NW
 - Size the tunnel and its appurtenances so they are large enough to accommodate future relief in the Northeast Boundary Area.

These criteria will provide relief for the identified flooding in the drainage area up to the design storm. In addition, the tunnel is sized large enough to allow future relief of other sub-sewer sheds in the Northeast Boundary area if relief is required in other areas in the future.

- <u>Storage Volume</u>: The tunnels system is designed to provide 157 million gallons of storage at a tunnel fill elevation of -24.0 (DC DPW Datum).
- <u>Tunnel Overflow Facilities</u>: Tunnel overflow facilities have been sited at Bolling Air Force Base (BAFB) and at CSO 019 which serves the Northeast Boundary area. After the tunnel is full, the BAFB overflow facility will typically convey flow from CSOs 005, 007, 009, and 011 through 018, while the overflow facility at CS0 019 will provide relief for the Northeast Boundary area combined sewer flow and relief flow for the flood prone locations in the Northeast Boundary area.
- <u>Tunnel Dewatering Pumping Station</u> In accordance with the TN/WW Plan, the facility will have an installed firm capacity of 225 mgd. To provide for future expansion, the facility will be designed to be expandable.
- <u>Other Aspects</u>: Analyses have been conducted during the facility planning regarding odor control, venting, hydraulic transients, access, isolation of the tunnel, monitoring and keeping the tunnel clean. These are described in detail in the Facility Plan document.



Case 1:00-cv-00183-TFH Document 124-4 Filed 01/15/16 Page 24 of 34



II-3:5-FI Anacostia River Projects Facility Plan Summary Report

Risk Management and Construction Planning

Underground construction for shafts and tunnels is a highly specialized field with inherent risks. Design and construction efforts and activities should, therefore, progress in concert with an appropriate risk management program. Section 8 of the Facility Plan discusses the risk management efforts accomplished to date and outlines a risk management program considered as part of facility planning efforts. Figure 8 below illustrates the relationship between the implementation elements of the projects and the risk management program as suggested in the Facility Plan.

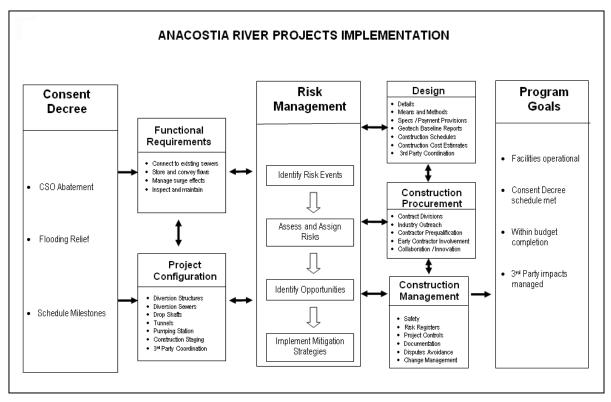


Figure 8: Program Implementation and Risk Management

The general risk management considerations diagrammed in Figure 8 will be evaluated further to develop a comprehensive approach in the future phases of the ARP implantation.

Additionally, the risk management program will need to include provisions to mitigate construction impacts on areas and neighborhoods during construction. Such provisions include by may not be limited to impacts to residences and businesses, traffic routes, noise, dust, utilities and other public concerns. The design and construction phases of the ARP program will, therefore, include outreach elements to accommodate public and institutional needs



Case 1:00-cv-00183-TFH Document 124-4 Filed 01/15/16 Page 25 of 34



II-3:5-FI Anacostia River Projects Facility Plan Summary Report

Geotechnical Investigations

Planning level geotechnical investigations have been made for the development of the Facility Plan. Most of these investigations have been completed, but some will continue through the end of 2008. Data from the latter investigations will be included in subsequent phases of project implementation. The geotechnical investigations have included research of existing information; geophysical surveys; borings by conventional rotary and sonic drilling methods; field instrumentation and testing programs; laboratory testing of recovered soil and rock samples; and groundwater monitoring. The Facility Plan includes a Preliminary Geotechnical Data Report as Appendix Volume III.

Figure 9 shows the locations of borings and geophysical surveys performed as part of the Facility Plan development. Figure 10 presents a general composite of the geological profile of the currently anticipated ground conditions along the tunnels alignments. Geotechnical investigations during design will provide more detailed information regarding the conditions which may be expected at specific shaft and structure locations as well as along the diversion sewers and tunnels alignments.



Case 1:00-cv-00183-TFH Document 124-4 Filed 01/15/16 Page 26 of 34

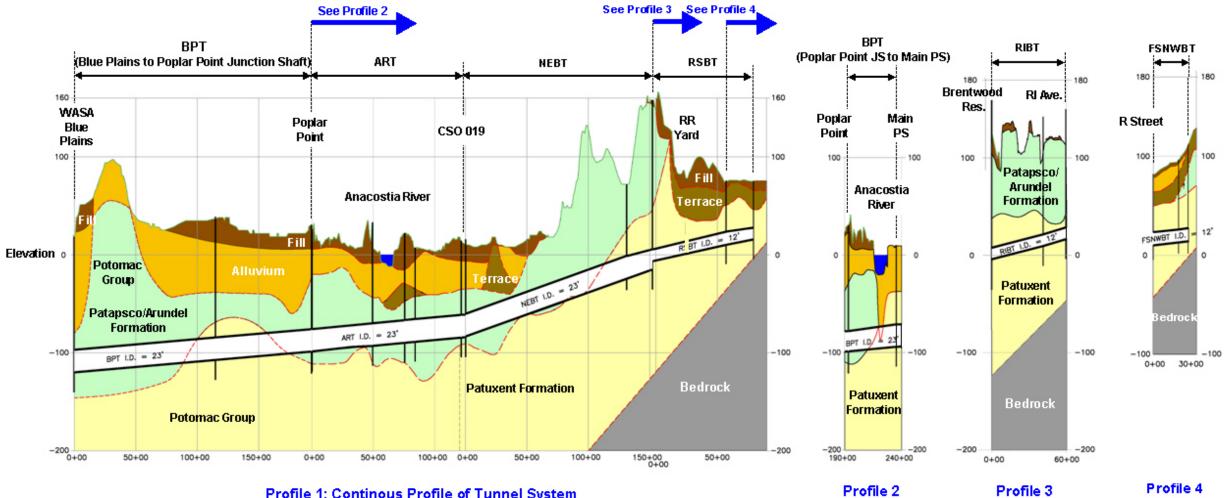




Figure 9: Locations of Borings and Geophysical Survey







Profile 1: Continous Profile of Tunnel System

Figure 10: Summary Geologic Profiles



II-3:5-FI Anacostia River Projects Facility Plan Summary Report

Profile 3

TUNNELS:

- BPT = Blue Plains Tunnel
- ART = Anacostia River Tunnel
- NEBT = Northeast Boundary Tunnel
- RSBT = R Street Branch Tunnel
- RIBT = Rhode Island Branch Tunnel
- FSNWBT = First Street NW Branch Tunnel



Project Permitting

The Consent Decree includes requirements relative to acquisition of permits and approvals associated with the ARP. These requirements include identification of the permits required for the ARP as well as the timing for submittals applications. Table 4 identifies the agencies and organizations that will require some type of permit or approval for construction of the facilities defined for the project. The detailed implementation schedule shown on Figure 7 also includes a graphical summary of the permits process timeline.

The permitting agencies and organizations presented in Table 4 have been divided into the following categories:

- Utility agencies
- District of Columbia (D.C.) agencies
- Regional agencies
- Federal agencies, including applicable military commands
- Private organizations/property owners

The permit requirements vary among the different agencies. Section 11 of the Facility Plan identifies, to the extent identified as being applicable, all of the agencies that will have jurisdiction over the planned alignments, and appurtenant facilities sites, and it outlines the requirements and procedures for obtaining a permit from each respective agency. Section 14 of the Facility Plan provides additional information relative to those agencies and other entities that will require on-going coordination beyond the formal permitting process throughout the design and construction periods.

Land Acquisition and Approvals

Section 12 of the Facility Plan provides a detailed listing of the property acquisitions, easements and agreements required for the project. The scope of the respective property acquisitions relative to the planned facilities and tunnels alignments are also shown on several figures included within Section 12. The evaluations of alternative tunnel alignments were based on locations that would minimize impacts on private property owners and establish the locations of tunnels corridors in public owned areas. Approximately 10 percent of the tunnels alignments and facilities defined in the Facility Plan are located on privately owned locations.

A summary of property owners identified on Figures 12-1 through 12-23 of the Facility Plan is presented in Table 5. More than 90 percent of the tunnels length is located below land owned by the United States Government and controlled by the military (Bolling Air Force Base and Anacostia Naval Annex) or the National Park Service, or below the public right-of-way. Various railroad companies, including CSX Railroad and WMATA own or control the land above approximately 6 percent of the tunnels length and private entities own the land above approximately 3 percent of the tunnels length.





Table 4, Sheet 1 of 3Project Permitting and Submittal Deadline RequirementsBased on Information Available During Facility Planning

													Age	ncy/Org	anizatio	n												
		ι	Jtilities	-						DC Ag	encies								Fed	eral Agen	cies				Oth	ier Agen	cies/Priv	vate
Contract Division Designation and Major Components	Potomac Electric Power	Company	Washington Gas Company	Telephone (Comcast/Verizon)	DC Water and Sewer Authority	District Department of Transportation	DC Office of Planning	Department of Consumer & Regulatory Affairs	Department of Health / D.C. Fire & Emergency Medical Services	District Department of Environment	Navy Research Laboratory	Deputy Mayor for Planning and Economic Development	Various Advisory Neighborhood Commissions	DC Department of Public Works	DC Department of Parks & Recreation	National Mall and Memorial Parks	U.S. Army Corps of Engineers	Department of the Interior (Marinas)	National Park Service - East	Bolling AFB (DoD) or Department of the Air Force	U.S. Navy	National Arboretum	National Capitol Planning Commission	U.S. Coast Guard (Sector Baltimore)	Washington Metropolitan Area Transit Authority	CSX Corporation	Private Property Owners	U.S. Postal Service
	Request for New Service	Utility Relocation Review	Utility Relocation Request	Utility Relocation Request	Construction Site Permit	Maintenance of Traffic Schemes	Document Review	Public Space Application/PSMA- WOSE/Others	Turnel Ventilation/Other Permit Approvals through DCRA & DDOT	ESC/SMP/NPDES	Property Access	Site Acquisition	Letter Notification	Site Layout Permit	Tree Protection Permit	RFK Stadium Access	404 Permit (s)	Document Review	Site Acquisition /Document Review	Document Review/Site Access Permit	Document Review/Site Access Permit	Document Review	Document Review	River Crossing	Real Estate Application	Document Review/Right of Entry Permit	Letter of Notification	Document Review
A BPT, BPTDS, BAFB-DS, PP-JS (excavation & support), MPS-DS, MOS-DC, and approach channel	At 30% design	At 30% design	_		2 mo. prior to 60% design	At 60% design	At NTP design	3 mo. prior to 60% design	At 30% design	3 mo. prior to 60% design	At NTP for design	At NTP for design	At 30% design	At 30% design	_	_	2 mo. Prior to 30%	_	2 mo. prior to 30% design	At NTP design	At NTP design		3 mo. prior to 60% design	At NTP design		—		_
B CSO 013-DC, CSO 014-DC and microtunnel	At 60% design	At 30% design	2 mo. prior to 60% design	At 30% design	2 mo. prior to 60% design	At 60% design	At NTP design	3 mo. prior to 60% design	_	3 mo. prior to 60% design	_	At NTP for design	At 30% design	At 30% design	_	_	_	_	_	_	_	_	3 mo. prior to 60% design	_		—		_
C CSO 019-S, CSO 019-N, CSO 019-JC-2 and approach channel	At 60% design	At 30% design	2 mo. prior to 60% design		2 mo. prior to 60% design	At 60% design	At NTP design	3 mo. prior to 60% design	_	3 mo. prior to 60% design	_	At NTP for design	At 30% design	At 30% design	2 mo. prior to const. NTP	At 30% design	_	_	2 mo. prior to 30% design	_	_	_	3 mo. prior to 60% design	_		—		_
D BAFB-OF, BPOS-DC and approach channel	At 60% design	At 30% design	60%	At 30% design		At 60% design	At NTP design	3 mo. prior to 60% design	_	3 mo. prior to 60% design		_	At 30% design	At 30% design	2 mo. prior to const. NTP	_	At 30% design	_	2 mo. prior to 30% design	At NTP design	_	_	3 mo. prior to 60% design	At NTP design		_		—
E CSO 015-DC, CSO 016-DC, CSO 017-DC, microtunnel and approach channel	At 60% design	At 30% design		At 30% design		design	At NTP design	3 mo. prior to 60% design	_	3 mo. prior to 60% design		At NTP for design	At 30% design	At 30% design	2 mo. prior to const. NTP		_	At 30% design		_	_	_	3 mo. prior to 60% design	_				—





Table 4, Sheet 2 of 3Project Permitting and Submittal Deadline RequirementsBased on Information Available During Facility Planning

													Age	ncy/Org	ganizatio	n												
		τ	J tilities							DC Ag	encies									eral Ageno	ies				Oth	ıer Ager	cies/Priv	vate
Contract Division Designation and Major Components	Potomac Electric Power	company	Washington Gas Company	Telephone (Comcast/Verizon)	DC Water and Sewer Authority	District Department of Transportation	DC Office of Planning	Department of Consumer & Regulatory Affairs	Department of Health / D.C. Fire & Emergency Medical Services	District Department of Environment	Navy Research Lab oratory	Deputy Mayor for Planning and Economic Development	Various Advisory Neighborhood Commissions	DC Department of Public Works	DC Department of Parks & Recreation	National Mall and Memorial Parks	U.S. Army Corps of Engineers	Department of the Interior (Marinas)	National Park Service - East	Bolling AFB (DoD) or Department of the Air Force	U.S. Navy	National Arboretum	National Capitol Planning Commission	U.S. Coast Guard (Sector Baltimore)	Washington Metropolitan Area Transit Authority	CSX Corporation	Private Property Owners	U.S. Postal Service
	Request for New Service	Utility Relocation Review	Utility Relocation Request	Utility Relocation Request	Construction Site Permit	Maintenance of Traffic Schemes	Document Review	Public Space Application/PSMA- WOSE/Others	Turnel Ventilation/Other Permit Approvals through DCRA & DDOT	ESC/SMP/NPDES	Property Access	Site Acquisition	Letter Notification	Site Layout Permit	Tree Protection Permit	RFK Stadium Access	404 Permit (s)	Document Review	Site Acquisition /Document Review	Document Review/Site Access Permit	Document Review/Site Access Permit	Document Review	Document Review	River Crossing	Real Estate Application	Document Review/Right of Entry Permit	Letter of Notification	Document Review
A BPT, BPTDS, BAFB-DS, PP-JS (excavation & support), MPS-DS, MOS-DC, and approach channel	At 30% design	At 30% design	_		2 mo. prior to 60% design	At 60% design	At NTP design	3 mo. prior to 60% design	At 30% design	3 mo. prior to 60% design	At NTP for design	At NTP for design	At 30% design	At 30% design	_	_	2 mo. Prior to 30%	_	2 mo. prior to 30% design	At NTP design	At NTP design	_	3 mo. prior to 60% design	At NTP design	_	_	_	_
B CSO 013-DC, CSO 014-DC and microtunnel	At 60% design	At 30% design	2 mo. prior to 60% design	At 30% design	2 mo. prior to 60% design	At 60% design	At NTP design	3 mo. prior to 60% design	_	3 mo. prior to 60% design	_	At NTP for design	At 30% design	At 30% design	_	_	_	_	_	_		_	3 mo. prior to 60% design	_	_	_		
C CSO 019-S, CSO 019-N, CSO 019-JC-2 and approach channel	At 60% design	At 30% design	2 mo. prior to 60% design		2 mo. prior to 60% design	At 60% design	At NTP design	3 mo. prior to 60% design	_	3 mo. prior to 60% design	_	At NTP for design	At 30% design	At 30% design	2 mo. prior to const. NTP	At 30% design	_	_	2 mo. prior to 30% design	_		_	3 mo. prior to 60% design	_	_	_	_	
D BAFB-OF, BPOS-DC and approach channel	At 60% design	At 30% design	2 mo. prior to 60% design	At 30% design	30% design	dogion	At NTP design	3 mo. prior to 60% design	_	3 mo. prior to 60% design			At 30% design	At 30% design	2 mo. prior to const. NTP	_	At 30% design		2 mo. prior to 30% design	At NTP design		_	3 mo. prior to 60% design	At NTP design		_		
E CSO 015-DC, CSO 016-DC, CSO 017-DC, microtunnel and approach channel	At 60% design	At 30% design	- con /	At 30% design		At 60% design	At NTP design	3 mo. prior to 60% design	_	3 mo. prior to 60% design	_	At NTP for design	At 30% design	At 30% design	2 mo. prior to const. NTP	_		At 30% design				_	3 mo. prior to 60% design	_	_	_		_





Table 4, Sheet 3 of 3Project Permitting and Submittal Deadline RequirementsBased on Information Available During Facility Planning

														Age	ency/Org	ganizatio	n												
	ļ		τ	J tilities	-						DC Ag	encies								Fed	eral Ageno	ries				Oth	ier Ager	cies/Priv	vate
C	ontract Division Designation and Major Components	Potomac Electric Power	company	Washington Gas Company	Telephone (Comcast/Verizon)	DC Water and Sewer Authority	District Department of Transportation	DC Office of Planning	Department of Consumer & Regulatory Affairs	Department of Health / D.C. Fire & Emergency Medical Services	District Department of Environment	Navy Research Lab oratory	Deputy Mayor for Planning and Economic Development	Various Advisory Neighborhood Commissions	DC Department of Public Works	DC Department of Parks & Recreation	National Mall and Memorial Parks	U.S. Army Corps of Engineers	Department of the Interior (Marinas)	National Park Service - East	Bolling AFB (DoD) or Department of the Air Force	U.S. Navy	National Arboretum	National Capitol Planning Commission	U.S. Coast Guard (Sector Baltimore)	Washington Metropolitan Area Transit Authority	CSX Corporation	Private Property Owners	U.S. Postal Service
		Request for New Service	Utility Relocation Review	Utility Relocation Request	Utility Relocation Request	Construction Site Permit	Maintenance of Traffic Schemes	Document Review	Public Space Application/PSMA- WOSE/Others	Tunnel Ventilation/Other Permit Approvals through DCRA & DDOT	ESC/SMP/NPDES	Property Access	Site Acquisition	Letter Notification	Site Layout Permit	Tree Protection Permit	RFK Stadium Access	404 Permit (s)	Document Review	Site Acquisition /Document Review	Document Review/Site Access Permit	Document Review/Site Access Permit	Document Review	Document Review	River Crossing	Real Estate Application	Document Review/Right of Entry Permit	Letter of Notification	Document Review
Bł	A PT, BPTDS, BAFB-DS, PP-JS (excavation & support), MPS-DS, MOS-DC, and approach channel	At 30% design	At 30% design	_		2 mo. prior to 60% design	At 60% design	At NTP design	3 mo. prior to 60% design	At 30% design	3 mo. prior to 60% design	At NTP for design	At NTP for design	At 30% design	At 30% design	_	_	2 mo. Prior to 30%	_	2 mo. prior to 30% design	At NTP design	At NTP design	_	3 mo. prior to 60% design	At NTP design	_	_	_	_
C	B O 013-DC, CSO 014-DC and microtunnel	At 60% design	At 30% design	2 mo. prior to 60% design	At 30% design	2 mo. prior to 60% design	At 60% design	At NTP design	3 mo. prior to 60% design	_	3 mo. prior to 60% design		At NTP for design	At 30% design	At 30% design	_	_	_	_	_	_	_	_	3 mo. prior to 60% design	_		_		_
(C CSO 019-S, CSO 019-N, CSO 019-JC-2 and approach channel	At 60% design	At 30% design	2 mo. prior to 60% design		2 mo. prior to 60% design	At 60% design	At NTP design	3 mo. prior to 60% design	_	3 mo. prior to 60% design		At NTP for design	At 30% design	At 30% design	2 mo. prior to const. NTP	At 30% design	_		2 mo. prior to 30% design	_			3 mo. prior to 60% design	_				_
	D BAFB-OF, BPOS-DC and approach channel	At 60% design	At 30% design	6004	At 30% design	30% design	At 60% design	At NTP design	3 mo. prior to 60% design	_	3 mo. prior to 60% design		_	At 30% design	At 30% design	2 mo. prior to const. NTP	_	At 30% design		2 mo. prior to 30% design	At NTP design	_	_	3 mo. prior to 60% design	At NTP design		_	_	—
	E CSO 015-DC, CSO 016-DC, SO 017-DC, microtunnel and approach channel	At 60% design	At 30% design		At 30% design		design	At NTP design	3 mo. prior to 60% design	_	3 mo. prior to 60% design		At NTP for design	At 30% design	At 30% design	2 mo. prior to const. NTP	_	_	At 30% design	_	_	_	_	3 mo. prior to 60% design		_	_		_





Table 5Summary of Property Owners along the Proposed TunnelsSystem Alignments

Property Owners	Approximate Length of Tunnel (Ft)	% of Total Length
Public Right-of-Way	20,775	32.9%
National Park Service (USA)	18,260	28.9%
Military (BAFB and Navy)	15,390	24.4%
Railroad Entities	4,025	6.4%
US Army Corps of Engineers (USA)	2,300	3.6%
Private Property	1,915	3.0%
USA (other)	1,725	2.7%
National Arboretum (USDA)	1,660	2.6%
District of Columbia	1,370	2.2%
WASA controlled (owned by DC and/or USA)	510	0.8%
PEPCO	105	0.2%
Total	68,035	100%



Case 1:00-cv-00183-TFH Document 124-4 Filed 01/15/16 Page 33 of 34



II-3:5-FI Anacostia River Projects Facility Plan Summary Report

Public Notification

A visual CSO notification system has been installed and is in operation on the Anacostia River as shown on Figure 11. Under the Consent Decree, at least three additional systems are required. Because extensive redevelopment planning and new bridge construction planning is underway all along the Anacostia River in the area of all the CSO outfalls, it is not practicable, at this time, to finalize the details of the public notification system. For example, some of the redevelopment plans are considering new public access to the river, but the locations and other details are only conceptual. In view of the circumstance associated with the redevelopment and bridge construction, the Authority proposes to include the visual notification systems under Contract Division H, Anacostia River Tunnel, which is scheduled for award of design by November 1, 2011.



Figure 11: CSO Warning Lights on Anacostia River



Case 1:00-cv-00183-TFH Document 124-4 Filed 01/15/16 Page 34 of 34



II-3:5-FI Anacostia River Projects Facility Plan Summary Report

Other ARP Implementation Factors

The ARP have been developed at this stage to a level sufficient to proceed to detailed design and construction. However, uncertainties remain, and these uncertainties could impact the design and schedule of the facilities included in the Facility Plan. In addition to uncertainties discussed under project setting, risk management and construction planning, geotechnical information, permitting and land acquisition, there are those criteria, standards, regulations, laws, guidelines and assumptions upon which the ARP and schedule are based. The following list includes, but may not be limited to, factors for which changes from the bases upon which the Facility Plan has been prepared, could require changes to the ARP and the implementation schedule:

- Those items listed in subsection 13.7 of the LTCP, Final Report, July 2002
- EPA's approval and approval conditions of the Authority's Blue Plains Total Nitrogen Removal/Wet Weather Plan, LTCP Supplement No. 1, Final, October 2007
- The terms and conditions related to nitrogen removal and the combined sewer system in the proposed and final reissued NPDES permit for Blue Plains
- The terms and conditions in a modified Consent Decree necessary to incorporate LTCP Supplement No. 1 and the Facility Plan
- Actions, decision, conditions and delays created, caused or contributed by third
 parties that impact the design and schedule bases of the ARP included in the Facility
 Plan. Third parties include, but may not be limited to, the parties to the Consent
 Decree, other than the Authority, and all their branches, departments and agencies;
 utility agencies, transportation agencies, the affected public, special interest groups,
 suppliers, and contractors.



APPENDIX E

DISTRICT OF COLUMBIA WATER AND SEWER AUTHORITY

DC CLEAN RIVERS PROJECT

APPENDIX E

SUMMARY OF GREEN/GRAY AND GREEN CONTROLS FOR THE POTOMAC AND ROCK CREEK SEWERSHEDS

December 2014

Prepared for:



Prepared by:



Program Consultants Organization Blue Plains Advanced Wastewater Treatment Plant 5000 Overlook Avenue, SW Washington, DC 20032

THIS PAGE INTENTIONALLY BLANK

Table of Contents

Table of Contents

1.	Introduction	
	1.1. Purpose	1-1
2.	Collection System Modeling	
	2.1. Background	2-1
	2.2. Model Development	2-6
	2.3. Model Application	2-7
3.	Green and Green/Gray Controls for Piney Branch and Potomac River	
	3.1. Green Controls for Piney Branch	3-1
	3.1.1.Scope	3-1
	3.1.2.Predicted Performance	3-1
	3.2. Green/Gray Controls for Potomac River	
	3.2.1.Scope	
	3.2.2.Predicted Performance	

List of Tables

Table 2-1 Annual Average Rainfall Conditions in the District	2-2
Table 2-3 SWMM5 LID Practice Parameters	2-10
Table 3-1 Piney Branch Predicted CSO Overflows in Average Year	3-2
Table 3-2 Predicted Water Quality in Rock Creek after Piney Branch (Seg. 17) in Average Year .	3-2
Table 3-3 Potomac River Predicted CSO Overflows in Average Year	3-5
Table 3-4 Potomac River Predicted Water Quality	3-5

List of Figures

Figure 2-1 Potomac Sewershed Model Elements	2-4
Figure 2-2 Piney Branch Sewershed model Elements	2-5
Figure 2-3 SWMM5 LID Control Routing	2-7
Figure 2-4 SWMM5 LID Control Representation	2-9
Figure 3-1 Green and Green/Gray Controls	3-6

THIS PAGE INTENTIONALLY BLANK

Introduction

1 Introduction

1.1 Purpose

The District of Columbia Water and Sewer Authority (DC Water) is implementing a Long Term Control Plan (LTCP or DC Clean Rivers Project, DCCR) to control combined sewer overflows (CSOs) to the District's waterways. The DCCR is comprised of a variety of projects including pumping station rehabilitations, targeted sewer separation, green infrastructure (GI) at DC Water facilities and a system of underground storage/conveyance tunnels to control CSOs. The DCCR is being implemented in accordance with a Consent Decree (LTCP Decree) signed by DC Water, the District, and the U.S Government, that specifies the schedule for implementation. Projects on the Anacostia River are first in the schedule and DC Water is implementing those projects in accordance with the Decree.

Unlike single-purpose gray infrastructure which uses tanks, tunnels and pipes to store and convey CSO, GI uses vegetation and soil to manage stormwater where it falls. GI has the ability to reduce stormwater and CSOs, and provide multiple environmental, social and economic benefits. Examples of these benefits include improved air quality, reduced heat island effects, improved property values and creation of local jobs. In addition, GI consists of many small projects which can be brought on line as soon as individual projects are completed. In contrast, gray CSO projects can typically only be brought on line when all the elements are completed. Because of this, GI projects can provide earlier CSO reduction than all-gray projects.

Based on an assessment of the sewersheds, DC Water is proposing hybrid CSO controls for the Potomac and Rock Creek as follows:

- In Rock Creek, construct GI instead of the Piney Branch tunnel to control the Piney Branch CSO
- On the Potomac, construct a hybrid green and gray control system for the Potomac River CSOs

This document provides a summary of the green/gray and green controls for the Potomac and Rock Creek sewersheds.

DC Water has public noticed a detailed summary of the analysis supporting the green and green/gray controls in the following document: *Long Term Control Plan Modification for Green Infrastructure*, January 2014, DC Water.

THIS PAGE INTENTIONALLY BLANK

Collection System Modeling

2 Collection System Modeling

This section describes the use of DC Water's hydrologic and hydraulic model to predict sewer system response to the proposed green and green/gray CSO controls. This section presents a brief background on the models employed followed by discussions of the model development and the model application.

2.1 Background

Hydrologic and hydraulic models are computer simulation tools used by planners and engineers to evaluate rainfall and runoff relationships in urban areas. The hydrologic model simulates the major components of the hydrologic cycle; that is, the physical processes of rainfall, evapotranspiration, storage, and runoff. The response of urban neighborhoods to rainfall is determined by the relative degree of imperviousness of surface features (e.g., rooftops, parking lots, roads, etc.) and the infiltration capabilities of the soils. The hydraulic model simulates the movement of runoff and sewer flows through the below-ground network of pipes and other infrastructure that make up the sewer system. Flow through the sewer system is determined by the capacity of pipes, pumps, and other hydraulic control structures, and by backwater conditions.

Hydrologic and hydraulic models are calibrated based on observed rainfall and flow data. The model parameters (e.g., infiltration rate, slope, roughness coefficient, etc.) are adjusted in calibration to an optimal point where the ability of the model to simulate the volume and timing of runoff events is maximized. Independent validation of models is done by gauging the ability of the model to simulate a separate group of rainfall/runoff events without adjustment of the model parameters. Model calibration and validation provide confidence in the ability of the models to "predict" the response of the system under a variety of conditions. This is particularly true when the calibration and validation data sets include a wide variety of rainfall and flow conditions.

Identifying a dataset that represents average rainfall conditions for use in the hydrologic model is a fundamental first step in model development. As part of the evaluation of the original LTCP, DC Water analyzed over 50 years of hourly rainfall data at Ronald Reagan National Airport to identify an average rainfall period. The years from 1988 to 1990 were selected as the average rainfall period. This period was chosen because annual precipitation from these three years represent dryer conditions, wetter conditions, and average conditions compared to the long term average for the District. Table 2-1 compares the rainfall for these three years to the long term average.

Table 2-1. Annu	al Avera	age Rai	nfall Co	nditions in the Dist	rict
Statistic	1988	1989	1990	1988-1990 Avg	Long Term Avg ¹
Annual Rainfall (inches)	31.74	50.32	40.84	40.97	38.95
No. Events > 0.05 inches ²	61	79	74	71	74
Average Storm Duration (hours) ²	9.6	11.2	9.6	10.1	9.9
Average Maximum Intensity (in/hr)	0.15	0.18	0.15	0.16	0.15
Maximum Intensity (in/hr)	1.32	1.31	1.25	1.29	1.30
Percentile ³	14th	90th	68th	68 th	

Collection System Modeling

Notes: 1. Ronald Reagan National Airport hourly data, 1949-1998

2. Individual events separated by a minimum of 6 hours with no rain.

3. Percentile is based on total annual rainfall.

DC Water has used the MIKE URBAN Model and its predecessor (the MOUSE Model) for all of its hydrologic and hydraulic analyses dating back to 1998. Both models are products of DHI, formerly the Danish Hydraulic Institute (www.dhigroup.com).The models were applied to support a wide range of projects and studies including development of the original LTCP for the combined sewer system (CSS). The MOUSE Model incorporating both hydrologic and hydraulic modeling capabilities was selected by DC Water in 1998 to support development of the LTCP. MOUSE was chosen at the time because it had the capability to directly simulate Real Time Control (RTC) operations, a feature that was not then available in the widely-used Storm Water Management Model (SWMM).

During model development, sewersheds for both the CSS and the municipal separate storm sewer system (MS4) in the District were delineated based on sewer maps and topography. Hydrology parameters in the hydrologic model (e.g., pervious vs. impervious, infiltration, etc.) were based on available soil, land use, and zoning maps. Hydraulic controls (e.g., regulators, pump stations, outfalls, inflatable dams, etc.) were based on drawings, pump curves, operations documents, and other studies.

Model calibration and validation was based on rainfall and flow records in the CSS collected during 1999-2000. This included 24 rainfall events for model calibration and another 20 rainfall events for model validation. Several rain gages in the District and observed rainfall at DC National Airport were used to drive the hydrologic model. The hydrologic model was calibrated ahead of the hydraulic model. Overall, the emphasis of calibration and validation was placed on developing a mass balance of flow at Blue Plains, and a reasonable representation of the frequency and volume of CSO discharges.

Since the original model was developed to support the LTCP, a number of software upgrades and model improvements have been made. DHI upgraded the MOUSE model engine to the current incarnation of MIKE URBAN in 2003. The upgrade to MIKE URBAN improved the model application in several ways. It was able to be applied in a continuous simulation mode, a very important consideration where long multiple year simulations are required. MIKE URBAN also included GIS-based software. This made it easier to use GIS data sets for impervious surfaces (e.g., roads, sidewalks, parking lots, etc.) and soils more spatially and directly. In addition, DC Water had

its sewer maps (i.e., counter maps) digitized and developed as a geodatabase that could be directly linked to MIKE URBAN. The result of this update was a much improved representation of surface conditions across the CSS in the hydrologic model. In addition, the pipe network in the hydraulic model was based on better information on pipe slopes, diameters, roughness, and other relevant characteristics. New and more robust flow data from suburban jurisdictions and from the District's separate sewer system were also integrated into the model boundary conditions. Figures 2-1 and 2-2 provide a visual representation of the model elements and the land cover for Potomac and Piney Branch sewersheds, respectively.

MIKE URBAN was recalibrated during the period 2005-2006 based on metered flow data for the collection system and Blue Plains. This flow data was supplemented with point rainfall data at National Airport and other District of Columbia stations, with radar rainfall estimates on a square kilometer basis available for some key rainfall events.

Since this recalibration, the MIKE URBAN model has continued to be employed in a number of capacities for DC Water. The model has been used for emergency operations planning, Inter Municipal Agreement (IMA) negotiations, multi-jurisdictional use facilities planning and cost allocation, the Anacostia Facilities Plan, the updated LTCP/Total Nitrogen-Wet Weather Plan, the Federal Triangle and other flood studies, and quarterly NPDES reporting of CSO estimates.

For DC Water's analysis of green infrastructure potential, a suite of modeling software packages (including MIKE URBAN and SWMM5) was evaluated to identify the best modeling tool to utilize. The results of this evaluation are presented in Technical Memorandum No. 2, Approach to Hydrologic and Hydraulic Modeling. This evaluation resulted in the selection of EPA's SWMM5 runoff application to perform the hydrologic evaluation and paired with the existing MIKE URBAN hydraulic model. EPA SWMM5 features options for explicit characterization and simulation of specific GI practices that the MIKE URBAN hydrologic model does not.

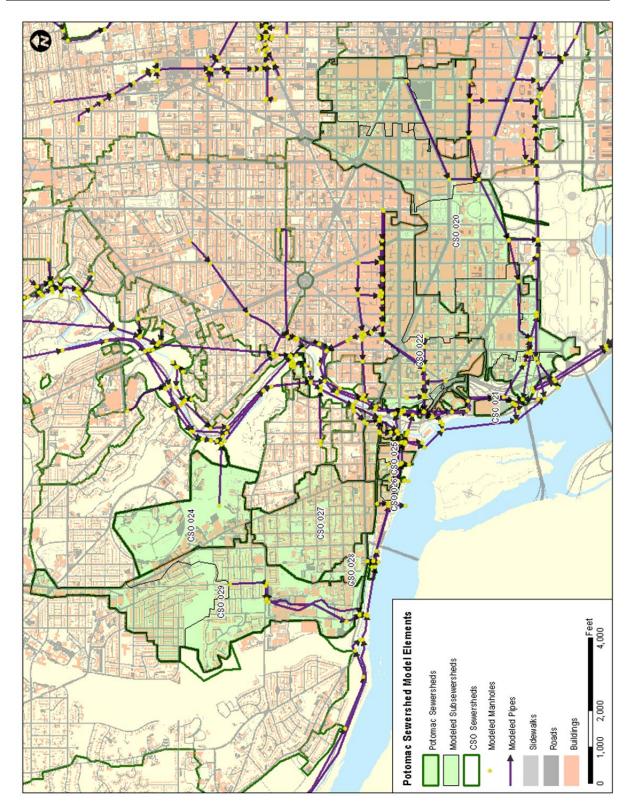


Figure 2-1. Potomac Sewershed Model Elements

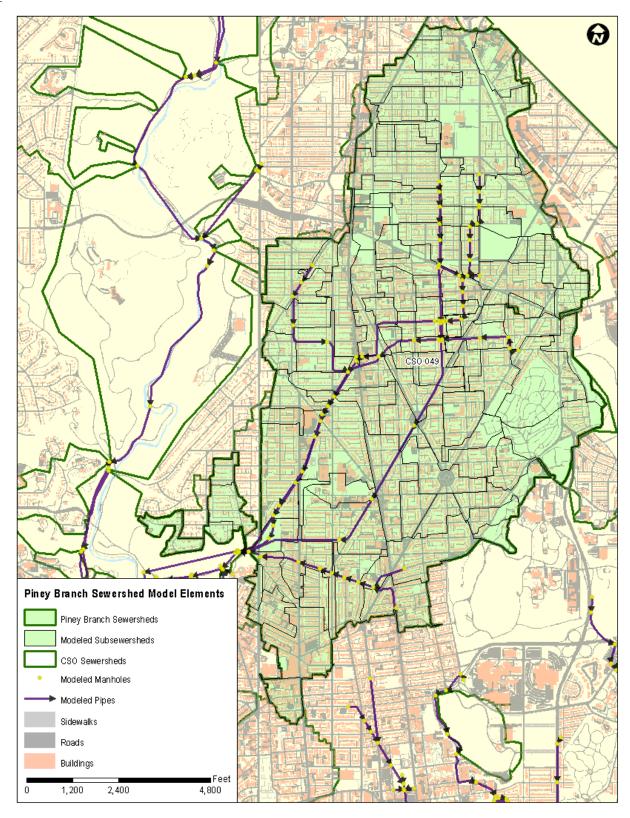


Figure 2-2. Piney Branch Sewershed Model Elements

2.2 Model Development

For this GI screening analysis, the SWMM5 hydrologic model was used for runoff simulation and the existing hydraulic portion of the MIKE URBAN model was used to model flow through the collection system. The SWMM5 runoff model was developed based on the runoff portion of the MIKE URBAN model as described below, and results were compared to the MIKE URBAN model to ensure consistency with previous model runs.

Historically, the purpose of the MIKE URBAN model was to predict combined sewer volumes and overflows entering receiving waters from the DC Water combined sewer service area. Developing a model for GI simulation requires finer subsewershed, pipe, and manhole resolution than previously existed in the MIKE URBAN runoff model. To accommodate this, the Piney Branch sewershed was redelineated to a higher resolution of 101 geographically separate model subsewersheds. Potomac model subsewersheds were deemed to be of sufficient resolution that finer delineations were unnecessary. There are 138 modeled subsewersheds throughout the Piney Branch and Potomac sewersheds with a median area of 19 acres. Ninety percent (90%) of the modeled subsewersheds are less than 140 acres.

Existing runoff parameters from MIKE URBAN were converted to SWMM5 runoff parameters. Parameters were copied when the exact analog to the MIKE URBAN parameter existed in SWMM5. Other parameters were converted to match as closely to the parameters in MIKE URBAN and then checked for consistency. Horton infiltration parameters were updated based on NRCS SSURGO soil data for the model area.

In order to effectively model water loss within GI practices, evapotranspiration (ET) was refined so that it could be applied to GI practices and the model in general. In MIKE URBAN, ET was applied only to water in storage, which was a representation of green infrastructure practice storage. SWMM5 does not have an option to apply ET solely to a practice; instead it is applied to the model as a whole. ET for SWMM5 was based on daily temperatures and climate at the Ronald Reagan Washington National Airport using a modified Thornwaite approach. Of the several accepted methods that could be used to approximate ET, this approach provided results most similar to the MIKE URBAN runoff model.

The models were run for the 1988-1990 period for validation. Time series output from both SWMM5 and MIKE URBAN runoff models was used as an input to the MIKE URBAN hydraulic model. Several metrics were used to compare the two models and insure the SWMM5 model was consistent with the MIKE URBAN runoff model including runoff volume, overflow volume, and frequency of CSO overflows.

2.3 Model Application

GI practices are represented in SWMM5 as "LID controls" (Low Impact Development). LID controls were used in the model for the Piney Branch and Potomac River areas of the combined sewer area. SWMM5 is a lumped parameter model that assumes uniformity across a single modeled sewershed. This means that LID controls were designed to represent the total of all GI practices contained within the modeled sewershed instead of representing each GI practice separately. This is common practice in a lumped parameter model.

GI practices are grouped into the four following LID control categories based on their general design and purpose:

- Rain Barrels
- Cisterns
- Bioretention
- Porous Pavement

Each type of LID control treats runoff from a specific area and drainage areas do not overlap. In SWMM5, each of the contributing areas to the four types of LID control is simulated as a separate subcatchment. Each type of impervious cover exists throughout the Potomac and Rock Creek sewersheds leading to a generally uniform distribution of LID controls. The modeling analysis focused on aggregate area of each impervious cover type without regard to public or private ownership. For scenarios that examine a high level of GI control, it is possible that opportunities for private GI implementation could be limited. In these cases, it is assumed that opportunities exist on public-owned property to compensate for the lack of opportunity on private property, and runoff passes through public property before entering the collection system.

In SWMM5, runoff from the surface to be treated by an LID control is routed to the control before entering the hydraulic model (MIKE URBAN). For example, if the scenario calls for 30% GI treatment, 30% of the contributing area from the variety of types of impervious surfaces is routed to LID controls identified for the specific type of impervious surface. Runoff not entering a LID control flows directly to the hydraulic model. Figure 2-3 shows the modeling framework used by SWMM5 to route flow to LID controls.

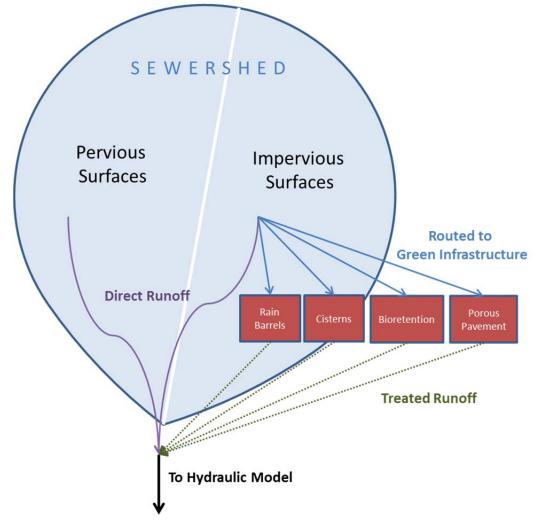


Figure 2-3: SWMM5 LID Control Routing

SWMM5 represents LID controls as shown in Figure 2-4. All LID controls use the same framework, with runoff entering the LID through the surface layer and passing to other layers or out of the LID practice through ET, overflow, underdrain, or infiltration based on parameters defined for each LID practice.

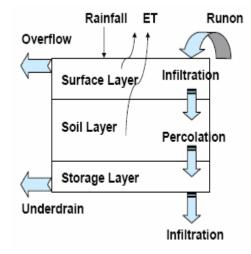


Figure 2-4. SWMM5 LID Control Representation

Each LID control is sized to completely contain the runoff volume produced from a 1.2 inch storm over the area treated. Other LID control parameters are determined based on accepted literature values for the types of LID controls and design guidelines used in the Concept Plan (see Technical Memorandum No. 3). Table 2-2 shows the LID control parameters used in the SWMM5 runoff model. Bioretention cell and porous pavement parameters for infiltration and underdrains varied due to site-specific soil conditions and infiltration potential across the modeled area.

Infiltration from each of the LID controls into the underlying soil is assumed to occur at a rate equal to the Horton method minimum infiltration rate for the subsewershed within which it is contained. This is a conservative assumption and accounts for probable soil compaction under the LID control.

Each LID control has a simulated underdrain. The underdrain diameter and height from the bottom of the control are optimized to allow the control to drain or infiltrate within 48 hours of the end of the storm and allow the water surface elevation in the control to remain below the surface of the practice. Rain barrels and cisterns do not have infiltration and the underdrains are simulated at the bottom of the control. Underdrain outflow from rain barrels is assumed to drain to the surface of the subshed where the rain barrel is located. Underdrain outflow from the other practices is assumed to flow directly into the collection system.

Table 2-2. SWMM5 LID Practice Parameters								
				Bioretention	Porous			
Parameter	Units	Rain Barrel	Cistern	Cell	Pavement			
Surface								
Storage depth	in			6	0.1			
Surface slope	%			0	1.9			
Soil/Pavement								
Thickness	in			24	6			
Porosity	frac			0.3	0.2			
Field Capacity	frac			0.105	0.105			
Wilting Point	frac			0.047	0.047			
Conductivity	in/hr			1.18	100			
Conductivity								
Slope				7	7			
Suction Head	in			1.4	1.4			
		St	orage					
Height	in	36	36	18	36			
Void Ratio				0.67	0.67			
Infiltration	in/hr			Varies	Varies			
Clogging Factor				0	0			
Drain								
Drain Coef.	in/hr	0.25	0.25	Varies	Varies			
Drain Exponent		0.5	0.5	0.5	0.5			
Drain Offset	in	0	0	Varies	Varies			
Drain Delay	hr	0	0					

Table 2-2. SWMM5 LID Practice Parameters

Various implementation scenarios were simulated to evaluate the expected runoff reduction and resulting tunnel size resulting from implementing various distributions of LID practices described above. The specific scenarios, the modeling approach, and the modeling results are presented in Section 5.

3 Green and Green/Gray Controls for Piney Branch and Potomac River

DC Water is proposing to modify its LTCP to change the CSO control plan for Piney Branch and the Potomac River. The proposed control plan includes green and green/gray controls. Each control technology will be used where it is the most appropriate. The hybrid green/gray controls are predicted to provide a degree of CSO control equivalent to the gray controls in the LTCP. The hybrid approach will have a higher socio economic benefit to the District, especially in the communities served by GI. Figure 3-1 at the end of this section summarizes the proposed controls as compared to the LTCP.

3.1 Green Controls for Piney Branch

3.1.1 Scope

GI will treat approximately 30% (or 365 acres) of the impervious area in the Piney Branch drainage area, providing control for CSO 049. GI will be sized to provide a retention capacity equivalent to 1.2" of rain falling on an impervious surface. GI projects may include bioretention practices (bioretention cells, bioswales, vegetated filter strips, and tree box filters), rooftop collection practices

Piney Branch 30% GI Implementation Total Sewershed area = 2,329 acres Impervious area = 1,215 acres GI @ 30% of Impervious Area = 365 acres

(green roofs, blue roofs, downspout disconnection, rain barrels, and cisterns), permeable pavement, and large-volume underground storage. These facilities will be constructed in both public and privately-owned spaces. In addition to GI, targeted sewer separation may be utilized to offload storm water from the combined sewer system.

In addition to GI, the weir height of the existing diversion structure serving CSO 049 will be raised to increase the capture of combined sewage. The resulting captured sewage will be diverted to the existing East Rock Creek Diversion Sewer for conveyance to Blue Plains for treatment This control structure modification is not predicted to increase overflow frequency or volume at other downstream CSOs in the Rock Creek sewershed.

3.1.2 Predicted Performance

Hydraulic modeling predictions indicate that GI implementation and modifications to Structure 70 will eliminate the need to construct 9.5 MG of tunnel storage included in the LTCP. The GI program is predicted to provide a degree of CSO control equivalent to the gray controls in the LTCP, as summarized in Table 3-1.

Predicted water quality is summarized in Table 3-2 and the GI controls are predicted to provide a degree of water quality performance in the receiving water equivalent to the gray controls in the LTCP.

Table 3-1

Piney Branch Predicted CSO Overflows in Average Year

Parameter	Before LTCP ¹	LTCP	Green Controls ²
No. of Overflows (#/avg yr)	25	1	1
Overflow Volume (mg/avg yr)	39.73	1.41	<1
% reduction from Before LTCP		96%	96% or greater

Table 3-2Predicted Water Quality inRock Creek after Piney Branch (Segment 17) in Average Year

Parameter	Before LTCP ¹	LTCP	Green Controls ²
# Months Fecal Geomean>200 (all loads)	12	12	12
# Months Fecal Geomean>200 (CSO only)	0	0	0
# Days Fecal>200 (all loads)	335	335	335
# Days Fecal>200 (CSO Only)	24	1	1
# Days Fecal>200 (all loads) May - Sept	135	135	135
# Days Fecal>200 (CSO Only) May - Sept	15	1	1
# Months E. Coli Geomean>126 (all loads)	12	12	12
# Months E. Coli Geomean>126 (CSO only)	0	0	0
# Days E. Coli>126 (all loads)	365	365	365
# Days E. Coli>126 (CSO Only)	24	1	1
# Days E. Coli>126 (all loads) May - Sept	153	153	153
# Days E. Coli>126 (CSO Only) May - Sept	15	1	0
# Days D.O.< 5 mg/L (all loads)	0	0	0
# Days D.O.< 5 mg/L (CSO Only)	0	0	0

Notes for Tables 3-1 and 3-2:

- 1. Results shown for Before LTCP are without Phase1 Controls in place (i.e. without inflatable dams, pumping station rehabilitations and Northeast Boundary Swirl Facility in operation).
- 2. At the low levels of CSO overflows projected herein, model accuracy is highly dependent on many variables such as the accuracy of rainfall data, information on the drainage area and other factors. Further, additional overflows will occur for rain events which exceed or are not represented in the average year. The model predictions contained herein do not change the level of CSO control determined to be adequate to meet water quality standards which was included by DC Water in its LTCP, and subsequently approved by EPA and the D.C. Department of the Environment.

3.2 Green/Gray Controls for Potomac River

3.2.1 Scope

DC Water will construct the following controls for the Potomac River CSOs:

• Potomac Tunnel (CSOs 020 – 024)

The Potomac Storage Tunnel will capture CSOs 020 through 024. These outfalls serve the major interceptors draining Rock Creek and the large downtown areas in the Potomac sewershed. Given the large overflow volume produced by these outfalls and the highly urbanized nature of the sewershed, DC Water will construct gray infrastructure to control these CSOs. The tunnel in the LTCP was a 58 million gallon (mg) facility with a tunnel dewatering pumping station at the low end. After rain events, the pumping station would bleed captured flow via the existing system to Blue Plains for treatment. The large size of the tunnel was driven, in part, by the inability to completely dewatering the tunnel during back-to-back rain events.

As part of this modification, DC Water is proposing to construct a gravity tunnel from CSO 024 all the way to interconnect with the Blue Plains Tunnel on the Anacostia System. The total volume of the Potomac Tunnel will be 30 mg and the tunnel will be emptied by gravity. This configuration will create one interconnected tunnel system. The advantages of this system include:

- The Potomac and Anacostia Tunnel Systems will be interconnected, with a total system storage volume of 187 mg (30 mg for the Potomac + 157 mg for the Anacostia River Tunnel System). Since rainfall has both geographic and temporal variability, the interconnection of the tunnel system improves the ability of the system to provide CSO control. As an example, intense rain events in one part of the District can utilize the tunnel system volume as needed to control overflows. This, combined with the sewer separation and GI, allows the 30 mg Potomac Tunnel to provide a degree of control equivalent to the gray controls in the LTCP.
- The gravity tunnel does not require construction of a new pumping station in the National Mall area. This preserves space for other higher value use. In addition, it reduces the need operation and maintenance associated with a complex mechanical system. Elimination of the pumping station also improves reliability and redundancy since the gravity tunnel does not require electrical power or other mechanical equipment to function.
- The gravity tunnel improves the reliability and operability of the existing sewer system. The system will be configured such that if Potomac Pumping Station loses power, then normal sanitary flows in the system will drop into the tunnel by gravity for conveyance to Blue Plains thereby preventing a dry weather overflow. Further, if Potomac Pumping Station or the Potomac Force Mains experience equipment failures

or need to be worked on for repair or maintenance, the gravity tunnel can be used as a backup to convey flows to Blue Plains for treatment.

• The gravity Potomac Tunnel is more environmentally responsible because it eliminates the need for an energy intensive pumping station.

• Separation of Combined Sewers (CSOs 025 – 026)

The drainage areas for CSO 025 (17 acres) and CSO 026 (3 acres) are very small and,

therefore, it is practical to separate the tributary combined sewers. Separation will result in the elimination of combined sewer overflows from these sewersheds.

Green Infrastructure (CSOs 027 – 029) GI will provide CSO control in these outlying sewersheds. GI will treat 30% of impervious areas in the CSO 027 and 028 sewersheds, and 60% of impervious areas in the CSO 029 sewershed, for a total of 133 impervious acres. GI will be sized to provide capture equivalent to 1.2" of rain falling on an impervious surface. GI projects may include bioretention practices (bioretention cells, bioswales, vegetated filter strips, and tree box filters), rooftop collection practices (green roofs, blue roofs, downspout disconnection, rain barrels, and cisterns), permeable pavement, and large-volume underground storage. In addition to GI, targeted sewer separation may be utilized to offload storm water from the combined sewer system. Diversion structures within the CSO 027, 028, and 029

CSO 025 Separation Sewershed = 17 acres

CSO 026 Separation Sewershed = 3 acres

CSO 027 30% GI Implementation Sewershed = 164 acres Impervious = 104 acres 30% GI = 31 acres CSO 028 30% GI Implementation

Sewershed = 21 acres Impervious = 13 acres 30% GI = 4 acres

CSO 029 60% GI Implementation Sewershed = 330 acres Impervious = 164 acres 60% GI = 98 acres

sewersheds will be modified to increase diversion capacities. The diversion structure improvements coupled with the GI are predicted to provide a degree of CSO control comparable to the LTCP.

3.2.2 Predicted Performance

Hydraulic modeling predictions indicate that the hybrid green/gray controls are predicted to provide a degree of CSO control equivalent to the gray controls in the LTCP. Predicted CSOs are summarized in Table 3-3. Predicted water quality is summarized in Table 3-4 and the data show that the GI controls are predicted to provide a degree of water quality performance in the receiving water equivalent to the gray controls in the LTCP.

Potomac River Predicted CSO Overflows (Average Year) Green/Gray Controls² Before LTCP¹ LTCP Parameter No. of Overflows 74 4 4 (#/avg yr) **Overflow Volume** 953 79 59 (mg/avg yr) % reduction from Before LTCP 92% or greater ---92%

Table 3-3

 Table 3-4

 Potomac River Predicted Water Quality

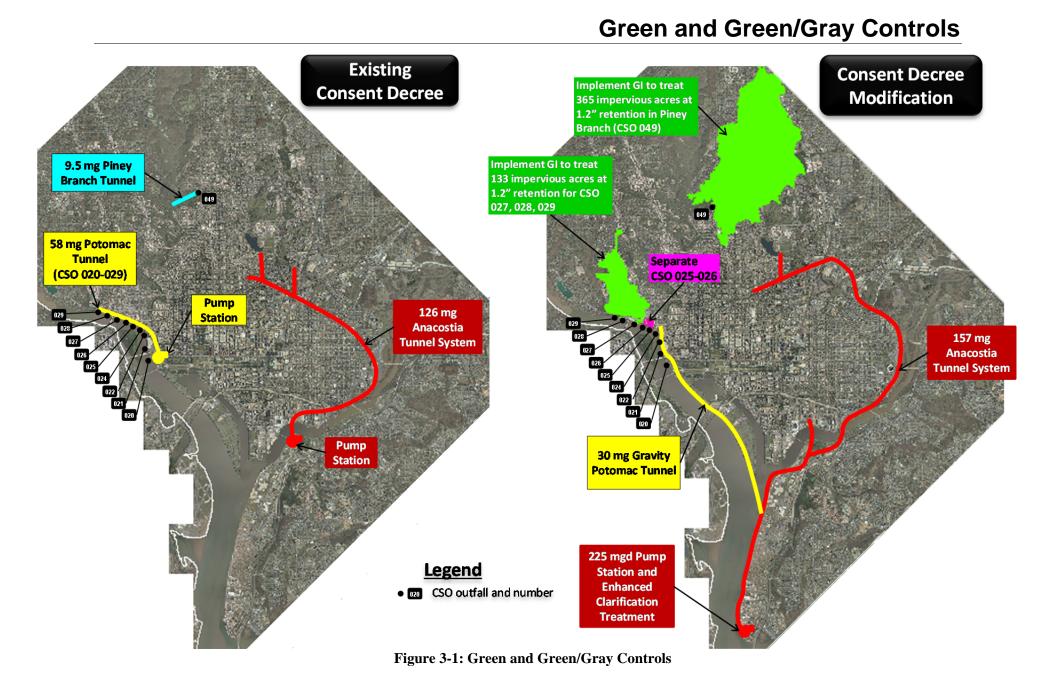
 Memorial Bridge (Segment 6) in Average Year

Parameter	Before LTCP ¹	LTCP	Green/Gray Controls ²
# Months Fecal Geomean>200 (all loads)	3	1	1
# Months Fecal Geomean>200 (CSO only)	0	0	0
# Days Fecal>200 (all loads)	142	109	109
# Days Fecal>200 (CSO Only)	57	6	3
# Days Fecal>200 (all loads) May - Sept	64	44	44
# Days Fecal>200 (CSO Only) May - Sept	33	4	1
# Months E. Coli Geomean>126 (all loads)	2	0	0
# Months E. Coli Geomean>126 (CSO only)	0	0	0
# Days E. Coli>126 (all loads)	118	77	74
# Days E. Coli>126 (CSO Only)	60	6	3
# Days E. Coli>126 (all loads) May - Sept	57	36	30
# Days E. Coli>126 (CSO Only) May - Sept	35	5	1
# days D.O.< 5 mg/L (all loads)	0	0	0
# days D.O.< 5 mg/L (CSO Only)	0	0	0

Notes for Tables 3-3 and 3-4:

1. Results shown for Before LTCP are without Phase1 Controls in place (i.e. without inflatable dams, pumping station rehabilitations and Northeast Boundary Swirl Facility in operation).

2. At the low levels of CSO overflows projected herein, model accuracy is highly dependent on many variables such as the accuracy of rainfall data, information on the drainage area and other factors. Further, additional overflows will occur for rain events which exceed or are not represented in the average year. The model predictions contained herein do not change the level of CSO control determined to be adequate to meet water quality standards which was included by DC Water in its LTCP, and subsequently approved by EPA and the D.C. Department of the Environment.



APPENDIX F

APPENDIX F GREEN INFRASTRUCTURE PROGRAM FOR THE POTOMAC AND ROCK CREEK SEWERSHEDS

I. Green Infrastructure Program Plan

Within 12 months after the Effective Date of the First Amendment to the Consent Decree, DC Water shall submit to EPA for approval pursuant to Section X (EPA Approval of Plans and Submissions) of this Consent Decree a Green Infrastructure Program Plan (the "GI Program Plan"). The GI Program Plan shall include the information described in subsections A, B, and C below:

A. Green Infrastructure Control Measures.

- 1. Identification and description of the GI control measures (including any targeted sewer separation projects) that DC Water intends to install (or have the District or other entities install on its behalf), the approximate locations of the sites for the measures, and the estimated cost to implement the measures.
- 2. The conceptual project location identifications and descriptions, and cost estimates for the measures that DC Water intends to install (or have the District or other entities install on its behalf), which shall correspond to the individual GI Projects set forth in the schedule in Section II of this Appendix F.
- 3. An estimate of the number of acres of land projected to be effectively retrofitted with GI in the Potomac and Rock Creek sewersheds prior to 2030 pursuant to the District's MS4 permit and storm water regulations.
- B. **Preservation and Maintenance of Constructed Green Infrastructure Projects**. A plan to (1) preserve and maintain the GI control measures installed pursuant to the GI Program Plan and (2) ensure that future site or land use changes do not result in the loss of the runoff reduction benefits of the GI control measures installed pursuant to the GI Program Plan, unless that loss is compensated for by other controls in the same CSO drainage area.
- C. **Public Outreach**. A plan to engage property owners in the Potomac and Rock Creek sewersheds and interested stakeholders to promote and facilitate installation of GI on private property and to ensure public input into the site selection process and concept design for the control measures that DC Water proposes to install as part of the GI Program Plan.

II. DC Water Implementation Schedule

DC Water shall construct and Place in Operation the GI control measures assigned to it and set forth in the GI Program Plan developed pursuant to Section I of this Appendix F in accordance with the following schedule.

- A. Six months prior to the award contract for construction for each of the projects listed in this section, DC Water shall submit a Project Description to EPA for review and comment. The Project Description shall contain:
 - 1. An identification of the CSO areas where the projects are to be implemented
 - 2. The types of GI control that are to be employed and the rational for their use
 - 3. The approximate location of the controls
 - 4. The estimated acreage that will be controlled to a 1.2" retention standard
 - 5. A schedule for implementation of the controls
 - 6. The estimated cost for each type of control to be employed
 - 7. The total cost for the Project
 - 8. Post Construction Monitoring and Modeling Program for this project to demonstrate the capture efficiency of the controls to be implemented
- **B.** Six months following the completion of a project's post construction monitoring program, DC Water shall submit a Post Construction report for EPA review and comment. The Post Construction Report shall contain:
 - 1. A comparison of planned projects under the Project Description and actual implemented projects:
 - (a) Costs
 - (b) Acreage treated to 1.2" retention standard
 - (c) Estimate of run-off control.
 - 2. Identification of barriers to implementation of projects and steps taken by DC Water and the District to address any identified barriers for this and future projects
 - 3. Post Construction Monitoring and Modeling Program results assessing the efficiency of the controls implemented

4. Changes proposed for future projects

C. Potomac Sewershed Projects: In accordance with the following schedule, construct GI, including targeted sewer separation, in the CSO 027, 028 and 029 sewersheds designed to:

- 1. Project No. 1: Control 44 acres to the 1.2" Retention Standard
 - (a) Award Contract for Construction: June 23, 2017
 - (b) Place in Operation: June 23, 2019
- 2. Project No. 2: Control 46 acres to the 1.2" Retention Standard
 - (a) Award Contract for Construction: June 23, 2022
 - (b) Place in Operation: June 23, 2024
- 3. Project No. 3: Control 43 acres to the 1.2" Retention Standard
 - (a) Award Contract for Construction: June 23, 2025
 - (b) Place in Operation: June 23, 2027
- 4. Controlled acres placed in operation in excess of those specified for a given project in this paragraph II.C may be credited against the acres required to be controlled on subsequent projects.
- 5. No later than 15 months following the Place in Operation date for Project No. 1 above, DC Water shall submit to EPA and the District Post Construction Monitoring Report No. 1 for the Potomac Sewershed Projects (Potomac Report No. 1). In addition to the information required in Subsection II.B above, the report shall contain DC Water's determination of the practicability of controlling at least 133 acres to the 1.2" Retention Standard in the CSO 027, 028 and 029 sewersheds by the Place in Operation deadline for Project No. 3 above based on its experience with implementing Project No. 1. Such determination shall consider the constructability, operability, efficacy, public acceptability and cost per impervious acre treated of the controls.
- 6. EPA shall either approve or disapprove of the determination required by Paragraph 5 above. If EPA fails to either approve or disapprove the determination within 180-days following receipt of Potomac Report No. 1, any subsequent deadline that is dependent upon such approval or disapproval shall be extended by the number of calendar days beyond the 180-day period that EPA uses to approve or disapprove the determination.

The process for approving or disapproving the determination shall be governed by Paragraph 39 of the Consent Decree.

- 7. In the event DC Water determines that it is not practicable to control at least 133 acres to the 1.2" Retention Standard in the CSO 027, 028 and 029 sewersheds by the Place in Operation deadline for Project No. 3 above and such determination is approved by EPA, DC Water shall:
 - (a) Plan, design, and construct the Potomac River Storage/Conveyance Tunnel with a total storage volume of not less than 40 million gallons, at any time up to, but no later than the following schedule
 - (i) Award Contract for Detailed Design: Three (3) months after EPA approval
 - (ii) Award Contract for Construction: Two (2) years and six (6) months after EPA approval
 - (iii) Place in Operation: Nine (9) years after EPA approval
 - (b) Be relieved of its obligation to implement Project Nos. 2 and 3 above; and
 - (c) Operate and maintain the GI constructed in Project No. 1 in accordance with its NPDES Permit.

D. Rock Creek Sewershed Projects: In accordance with the following schedule, construct GI, including targeted sewer separation, in the CSO 049 (Piney Branch) sewershed designed to:

- 1. Project No. 1: Control 20 acres to the 1.2" Retention Standard
 - (a) Award Contract for Construction: March 30, 2017
 - (b) Place in Operation: March 30, 2019
- 2. Project No. 2: Control 75 acres to the 1.2" Retention Standard
 - (a) Award Contract for Construction: January 23, 2022
 - (b) Place in Operation: January 23, 2024
- 3. Project No. 3: Control 90 acres to the 1.2" Retention Standard
 - (a) Award Contract for Construction: March 23, 2025
 - (b) Place in Operation: March 23, 2027

- 4. Project No. 4: Control 90 acres to the 1.2" Retention Standard
 - (a) Award Contract for Construction: September 30, 2027
 - (b) Place in Operation: September 30, 2029
- 5. Project No. 5: Control 90 acres to the 1.2" Retention Standard
 - (a) Award Contract for Construction: March 23, 2028
 - (b) Place in Operation: March 23, 2030
- 6. Controlled acres placed in operation in excess of those specified for a given project in this paragraph II.D. may be credited against the acres required to be controlled on subsequent projects.
- 7. No later than 15 months following the Place in Operation date for Project No. 1 above, DC Water shall submit to EPA and the District Post Construction Monitoring Report No. 1 for the Rock Creek Sewershed Projects (Rock Creek Report No. 1). In addition to the information required in Subsection II.B above, the report shall contain DC Water's determination of the practicability of controlling at least 365 acres to the 1.2" Retention Standard in the CSO 049 sewershed by the Place in Operation deadline for Project No. 5 above based on its experience with implementing Project No. 1. Such determination shall consider the constructability, operability, efficacy, public acceptability and cost per impervious acre treated of the controls.
- 8. EPA shall either approve or disapprove of the determination required by Paragraph 7 above. If EPA fails to either approve or disapprove the determination within 180-days following receipt of Rock Creek Report No. 1, any subsequent deadline that is dependent upon such approval or disapproval shall be extended by the number of calendar days beyond the 180-day period that EPA uses to approve or disapprove the determination. The process for approving or disapproving the determination shall be governed by Paragraph 39 of the Consent Decree.
- 9. In the event DC Water determines that it is not practicable to control at least 365 acres to the 1.2" Retention Standard in the CSO 049 sewershed by the Place in Operation deadline for Project No. 5 above and such determination is approved by EPA, DC Water shall:
 - (a) Construct a Rock Creek Storage Facility the (Facility), which shall store combined sewer flow from the Piney Branch Outfall, CSO 049, in accordance with DC Water's NPES Permit. The storage capacity of the Facility will be at least nine and one-half (9.5) million gallons. After the Facility is Placed in Operation, in the

event of wet weather causing the facility to be used for storage, DC Water shall dewater the Facility to the CSS as soon as practicable, but in no event longer than 59 hours, and shall convey the contents of the Facility to Blue Plains for treatment in accordance with DC Water's NPDES permit. The location of the Facility will be finalized during Facility Planning and design, but it will be between CSO 049 and Rock Creek and its approximate location is depicted in Page ES-9 of Appendix A to this Decree;

- (b) Plan, design, construct and Place in Operation the Facility at any time up to, but no later than the following schedule:
 - (i) Award Contract for Detailed Design: Three (3) years six(6) months after EPA approval
 - (ii) Award Contract for Construction: Five (5) years six (6) months after EPA approval
 - (iii) Place in Operation: Nine (9) years after EPA Approval
- (c) Be relieved of its obligation to implement Project Nos. 2, 3, 4 and 5 above; and
- (d) Operate and maintain the GI constructed in Project No. 1 in accordance with its NPDES Permit.
- **E.** Credit for Other Controlled Acres. Controlled acres from the implementation of the District's MS4 Permit and Stormwater Regulations will be credited against DC Water's obligations to control acres in paragraphs II.C. and II.D. if:
 - 1. They are located in the CSO areas targeted for GI implementation by DC Water; and
 - 2. The design of the control measures and their level of control has been verified by DC Water to achieve the 1.2" retention standard or any portion thereof. Where green infrastructure installations by any party do not meet the full 1.2" design criterion and are counted towards meeting the requirements of this consent decree, DC Water may proportionally credit the control achieved; and
 - 3. DC Water, the District or a private party has assumed operation and maintenance responsibilities in a legally binding document or as part of its statutory or regulatory authority.
- **F. DC Water Commitments to Coordinate with the District.** The commitments of DC Water in coordinating with the District are:

- 1. DC Water shall consult with the District's Program Coordinator and relevant District agencies in selecting planned GI projects proposed for District property or rights of way to ensure coordination with District infrastructure policies and priorities;
- 2. DC Water shall submit draft GI construction staging packages identifying facilities to be constructed, including preliminary engineering plans and specifications, staging areas, estimated construction durations, work hours and traffic management plans for review by the District and shall do so sufficiently in advance of construction of the various GI contract divisions in order to allow adequate time for the District to review the packages, for the District and DC Water to resolve any issues, and for the District to issue the permits before the expected start date of construction;
- 3. DC Water shall prepare 30%, 60%, 90% and 100% documents each for RFP and design for District review and comment prepared in accordance with terms agreed to by the District and DC Water;
- 4. DC Water shall submit a maintenance and monitoring plan, including the funding methodology, for each GI Project to the District agencies having jurisdiction.
- 5. DC Water shall submit applications for public space, construction, and any other necessary permits for each project or facility;
- 6. DC Water shall submit the documents required by this section sufficiently in advance of construction in order to allow adequate time for the District to review the document, for the District and DC Water to resolve any issues, and for the District to issue the permits or other legal authority before the expected start date of construction of the project.
- 7. DC Water shall work with the District to coordinate and align capital projects and expenditures, where feasible and practical, to allow implementation of the GI projects in a manner that enables the efficient use of resources and minimizes costs to the taxpayers and rate-payers.
- 8. DC Water shall assure that GI credited towards meeting DC Water's obligations to control acres in paragraphs II.C. and II.D is inspected no less than once every three years and that any deficiencies are corrected.

III. District of Columbia Government Commitments

- **A.** The commitments of the District in support of the GI Projects are:
 - 1. The District agrees to provide the public space necessary for DC Water to construct GI to control 365 acres to the 1.2" Retention Standard in the CSO 049 sewershed and 133 acres to the 1.2" Retention Standard in the

CSO 027, 028 and 029 sewersheds, less any acres controlled from implementation of the District's MS4 Permit and Stormwater Regulation. The District and DC Water will establish procedures for identifying GI locations, technologies, and issuance of permits for construction, operation and maintenance and other matters in a Memorandum of Understanding. The Memorandum of Understanding will be executed within 24 months of the Effective Date of the First Amendment to Consent Decree.

- 2. The District will appoint an executive-level District official as the District's Program Coordinator within 6 months of Effective Date of the First Amendment to the Consent Decree. The Coordinator will be charged with coordinating and expediting the work of the relevant District offices, departments and agencies;
- 3. After submission by DC Water of each construction staging package, the District shall review the proposed construction staging areas, construction durations, maintenance of traffic, parking mitigation, work hours and facilities to be constructed, and work with DC Water to resolve any concerns and issue approval letters identifying the conditions that must be met in order to obtain permits for construction;
- 4. The District shall issue permits for construction within thirty (30) business days of submittal of a complete application package prepared in accordance with an approval letter;
- 5. After submission and review of the maintenance and monitoring plan for a GI Project submitted by DC Water, the District shall issue permits or other legal authority to DC Water in advance of the completion of construction of the GI Projects allowing access for the maintenance and monitoring of the project; unless, as part of the maintenance and monitoring plan submitted by DC Water and approved by the District, the District or private party will be responsible for the maintenance and monitoring of the project.
- 6. The District shall revise its storm water policies regarding in-lieu fees to include the following:
 - (a) In-lieu fees paid by regulated projects in the CSO 027, 028, 029 and 049 sewersheds will be used to fund construction of GI in those sewersheds; and
 - (b) In-lieu fees paid by regulated projects in combined sewersheds will not be used to fund projects in combined sewersheds controlled by the Gray CSO Controls required by this Consent Decree.

- 7. The District shall submit a report to EPA for review and comment no later than March 1, 2016 identifying impediments to implementation of the GI Projects and identifying proposed changes to the regulations, codes, standards, guidelines and policies by reviewing the following items at a minimum:
 - (a) Storm water regulations and policies; including a review of the practicability of incentivizing storm water retention credits (SRCs) to maximize water quality benefits;
 - (b) District Department of Transportation ("DDOT") Design and Engineering Manual;
 - (c) Zoning regulations;
 - (d) Plumbing and Building Codes;
 - (e) DDOT Urban Forestry Guidelines;
 - (f) DDOT Green Infrastructure Standards; and
 - (g) DC Water Utility Protection Guidelines.
- 8. The District shall take the following actions with respect to the proposed amendments to the regulations, codes, standards and guidelines included in the reports described in paragraphs above:
 - (a) For statutory amendments, the District shall submit to the Council by no later than March 1, 2017, proposed legislation to enact the statutory amendments;
 - (b) For regulatory amendments that require Council approval, the District shall publish a notice of proposed rulemaking by March 1, 2017, and shall submit to the Council by no later than January 1, 2018, a proposed resolution to approve the final rules;
 - (c) For regulatory amendments that require Zoning Commission approval, the District shall submit proposed zoning language to the Zoning Commission for its approval by no later than March 1, 2017;
 - (d) For regulatory amendments that do not require Council or Zoning Commission approval, the District shall issue a notice of proposed rulemaking by March 1, 2017;
 - (e) For statutory amendments and for regulatory amendments that require Council approval, the District shall take such actions as are

necessary to obtain the Council's approval of the proposed legislation by March 1, 2018;

- (f) For regulatory amendments that require Zoning Commission approval, the District shall take such actions as are necessary to obtain the Zoning Commission's adoption of the regulatory amendments by March 1, 2018; and
- (g) For regulatory amendments that do not require Council or Zoning Commission approval, the District shall issue a notice of final rulemaking no later than March 1, 2018.
- **B.** <u>Anti-Deficiency Act Events</u>: Nothing in this Decree shall be construed to require an expenditure, obligation or contract in violation of the Anti-Deficiency Act, 31 U.S.C. §§ 1341 <u>et seq</u>. Where an expenditure, obligation or contract is subject to the Anti-Deficiency Act, the District's obligations shall be subject to the availability of appropriated funds.

IV. Additional Coordination between DC Water and District

DC Water and the District will work together to coordinate and align capital projects and expenditures, where feasible and practical, to allow implementation of the GI Projects in a manner that enables the efficient use of resources and minimizes costs to the taxpayers and rate-payers. As part of this process, the District and DC Water will identify capital projects in the sewersheds for CSO 027, 028, 029 and 049 that are projected to be completed during the subsequent three (3) years and that provide an opportunity to include more than \$200,000 of green infrastructure in excess of that required by District law. DC Water may request the District to incorporate in one or more of these projects GI in excess of that required by District law. The District agrees to grant such requests if DC Water agrees to fund the incremental design, construction, monitoring and maintenance costs of GI implemented by the District in excess of GI required by District law, the amount of such funding is agreed to by the District and DC Water, and the proposed GI is consistent with the District's current and potential future program for the project. Such excess GI will be credited to the acress required to be controlled in Subsections II.C and II.D of this Appendix F.

V. Reporting

A. Following EPA's approval of the GI Program Plan, DC Water shall report on the status of implementation of the GI Program Plan in each Quarterly Report required by Section XI (Reporting) of this Decree. The reports shall describe the status (i.e., in design, in procurement, under construction, or completed) of the control measure projects identified in the Plan. As part of the First Quarterly Report of each calendar year, DC Water shall include the following information for the prior calendar year:

- 1. Total acres of impervious area treated by GI installed and by sewer separation since the Effective Date of the First Amendment to the Consent Decree in the sewersheds for CSO 027, 028, 029 in the Potomac and CSO 049 (Piney Branch);
- 2. Acres of impervious area treated by GI pursuant to the District's MS4 permit and Stormwater Regulations installed since the Effective Date of the First Amendment to the Consent Decree in the sewersheds for CSO 027, 028, 029 in the Potomac and CSO 049 (Piney Branch); and the numbers of such acres credited in accordance with Section II.C of this Appendix F;
- 3. The activities the District and DC Water have taken to coordinate and align capital projects to minimize costs associated with implementation of the GI Projects by DC Water.